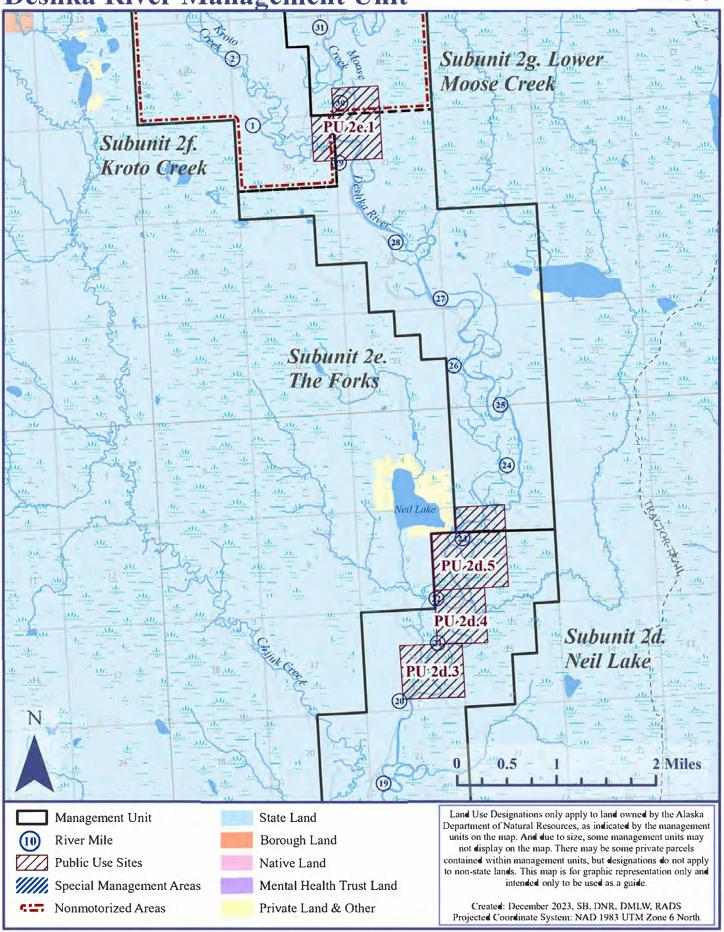


Deshka River Management Unit





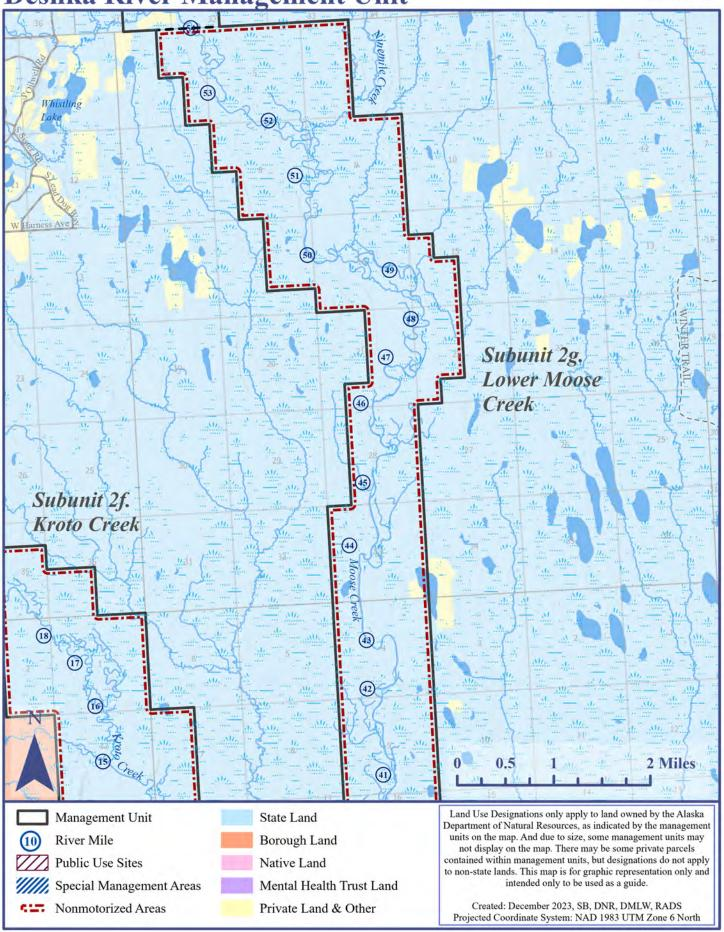
MAP 4 Deshka River Management Unit (15) (12) Subunit 2f. Kroto Creek Subunit 2g. Lower Moose Creek (34) 0.5 2 Miles Land Use Designations only apply to land owned by the Alaska Management Unit State Land Department of Natural Resources, as indicated by the management units on the map. And due to size, some management units may River Mile Borough Land not display on the map. There may be some private parcels contained within management units, but designations do not apply Public Use Sites Native Land to non-state lands. This map is for graphic representation only and ///// Special Management Areas intended only to be used as a guide. Mental Health Trust Land

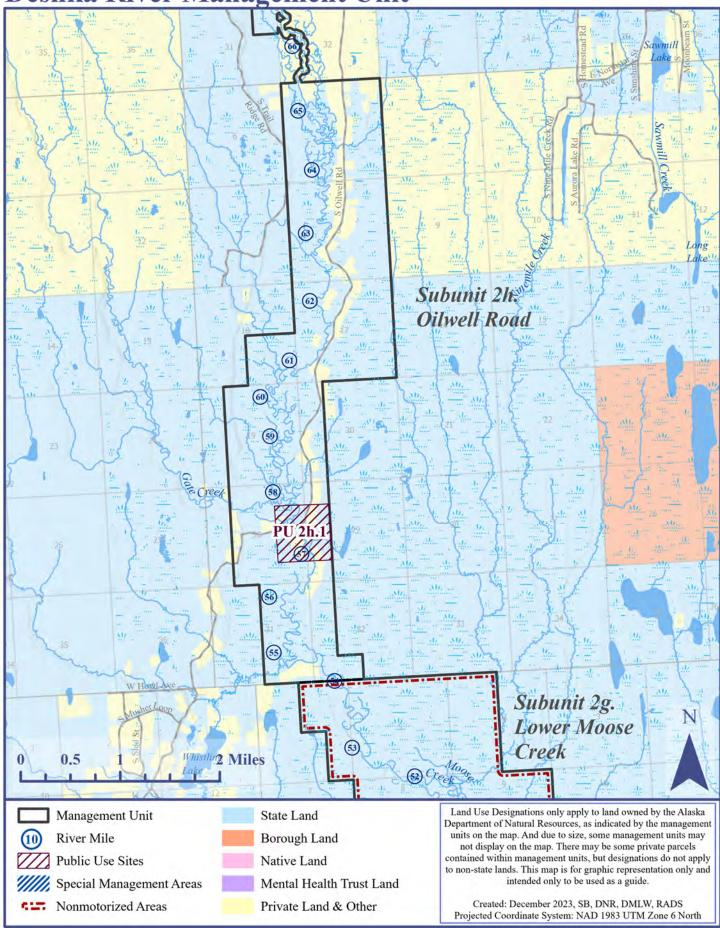
Nonmotorized Areas

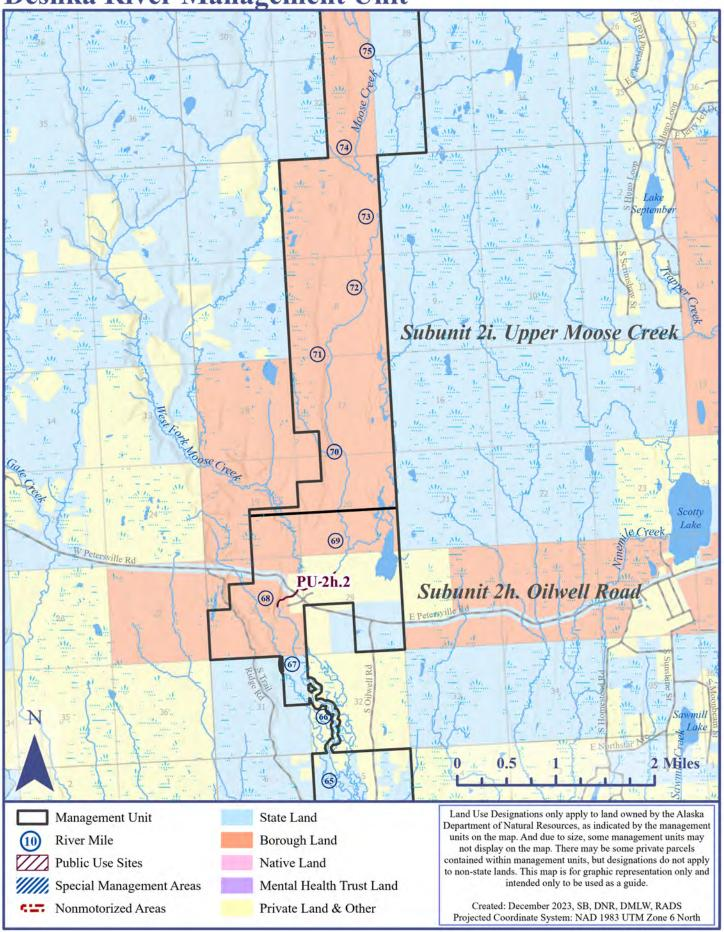
Private Land & Other

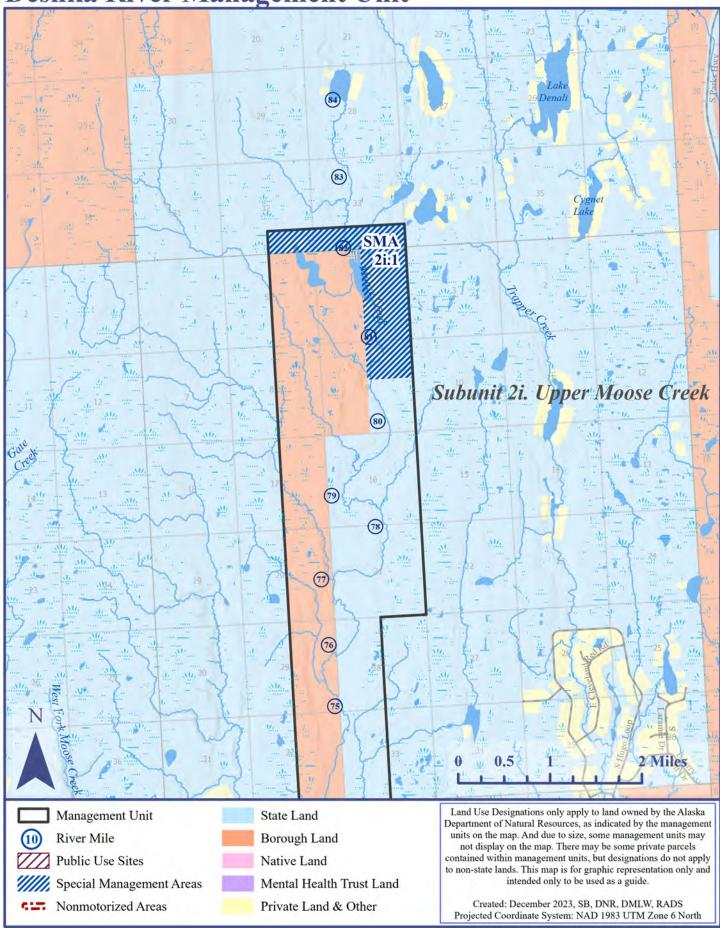
Created: December 2023, SB, DNR, DMLW, RADS

Projected Coordinate System: NAD 1983 UTM Zone 6 North



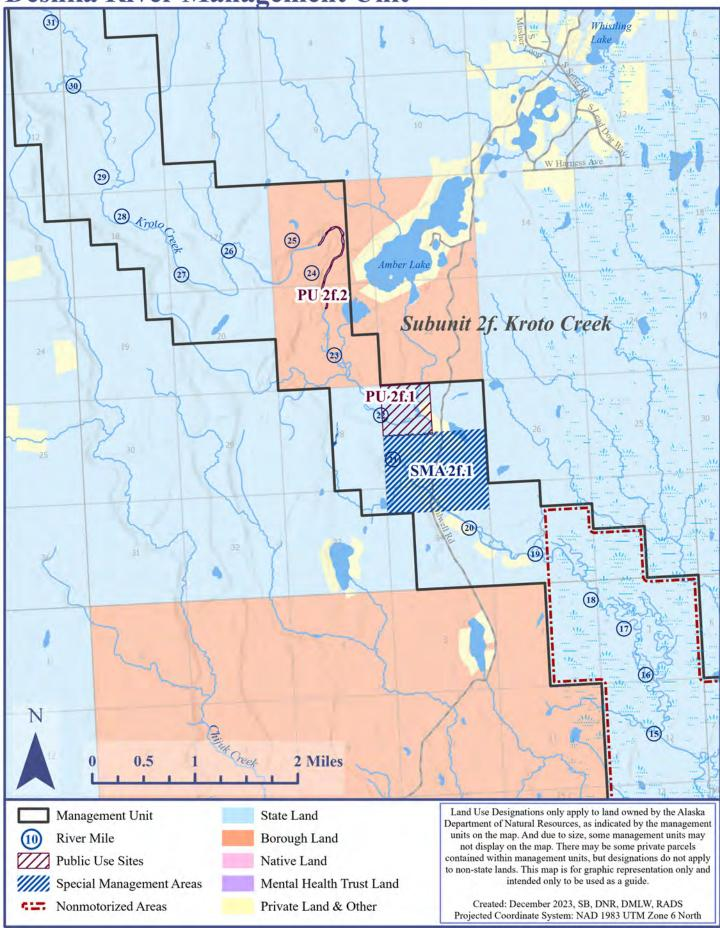




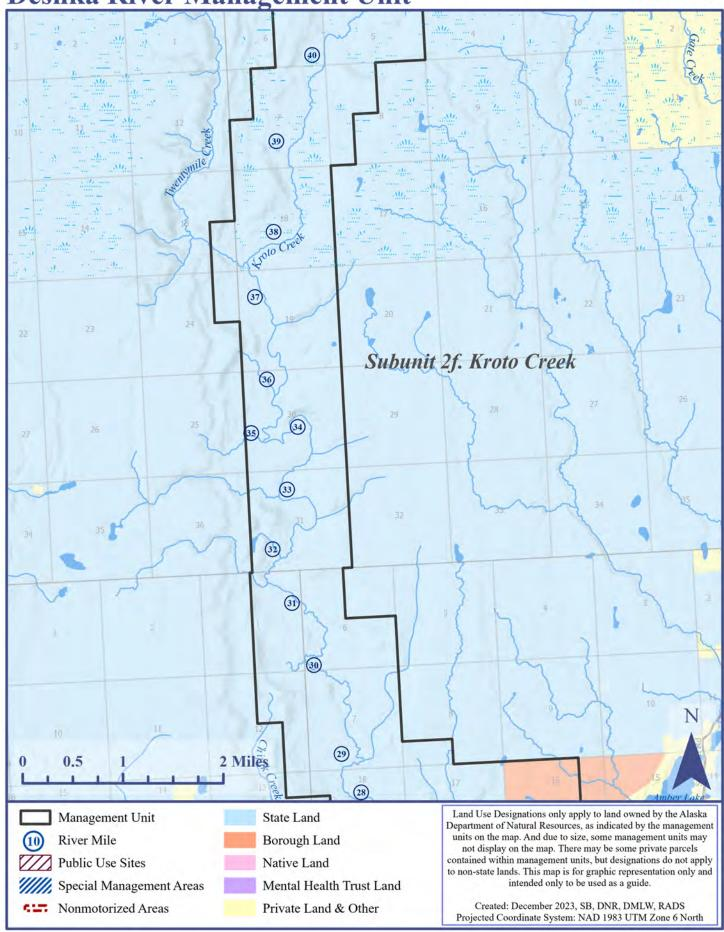


Deshka River Management Unit

MAP9



Deshka River Management Unit MAP 10



MAP 11 Deshka River Management Unit

