

# DEPARTMENT OF THE ARMY ALASKA DISTRICT, U.S. ARMY CORPS OF ENGINEERS REGULATORY DIVISION P.O. BOX 6898 JBER, ALASKA 99506-0898

JUL 28 2014

Heatherdale Resources Attention: Mr. Patrick Smith 1040 W Georgia Street, 15<sup>th</sup> Floor Vancouver, BC V6E 4H8

Dear Mr. Smith:

This is in response to your March 17, 2014, application for a Department of the Army (DA) permit to construct an 830-foot long by 6-inch diameter outfall line (of which 480-foot would occur below the high tide line of Moira Sound in both vegetated and unvegetated estuarine intertidal waters). The new discharge pipe would lead to the proposed marine discharge outfall at an elevation of 14-feet below mean lower low water on the seafloor. The estimated maximum amount of rock and/or concrete fill material to be placed below the high tide line of Moira Sound is 11 cubic yards to anchor the outfall line. It has been assigned file number POA-1982-290, Moira Sound, which should be referred to in all future correspondence with this office. The project site is located within Section 34, T. 78 S., R. 88 E., Copper River Meridian; USGS Quad Map Craig A-1; Latitude 55.0664° N., Longitude 132.1465° W.; at the Niblack Mine Exploration Project in Moira Sound on Prince of Wales Island, Alaska.

Based on our review of the information you furnished and available to us, we have preliminarily determined the above project area contains waters of the United States (U.S.), including wetlands, under the Corps' regulatory jurisdiction (Please see the attached Preliminary Jurisdictional Determination Form).

DA permit authorization is necessary because your project would involve work in and placement of structures and fill material into waters of the U.S. under our regulatory jurisdiction.

Based upon the information and plans you provided, we hereby verify that the work described above, which would be performed in accordance with the enclosed plan (sheets 1-7), dated June 2, 2014, is authorized by Nationwide Permit (NWP) No. 7, Outfall Structures. NWP No. 7 and its associated Regional and General Conditions can be accessed at our website at: www.poa.usace.army.mil/Missions/Regulatory/Permits.aspx. Regional Conditions F, G, and H apply to your project. You must comply with all terms and conditions associated with NWP No. 7, as well as with the special condition listed below:

Documentation of an Alaska Pollution Discharge Elimination System (APDES) permit authorized by Alaska Department of Environmental Conservation and a State of Alaska Tidelands Lease authorized by Alaska Department of Natural Resources to the applicant shall be required prior to construction.

Further, please note General Condition 30 requires that you submit a signed certification to us once any work and required mitigation are completed. Enclosed is the form for you to complete and return to us.

This verification is valid until March 18, 2017, unless the NWP is modified, reissued, or revoked. It is incumbent upon you to remain informed of changes to the NWPs. Nothing in this letter excuses you from compliance with other Federal, State, or local statutes, ordinances, or regulations.

Please contact me via email at Marcia.L.Heer@usace.army.mil, by mail at the address above, by phone at (907) 753-5759, or toll free from within Alaska at (800) 478-2712, if you have questions or to request paper copies of the regional and/or general conditions. For more information about the Regulatory Program, please visit our website at http://www.poa.usace.army.mil/Missions/Regulatory.aspx.

Sincerely,

Marcia L. Heer Project Manager

Maria J. Heer

Enclosures



### US Army Corps of Engineers Alaska District

Permit Number:

POA-1982-290

Name of Permittee:

Mr. Patrick Smith, Heatherdale Resources

Date of Issuance:

JUL 28 2014

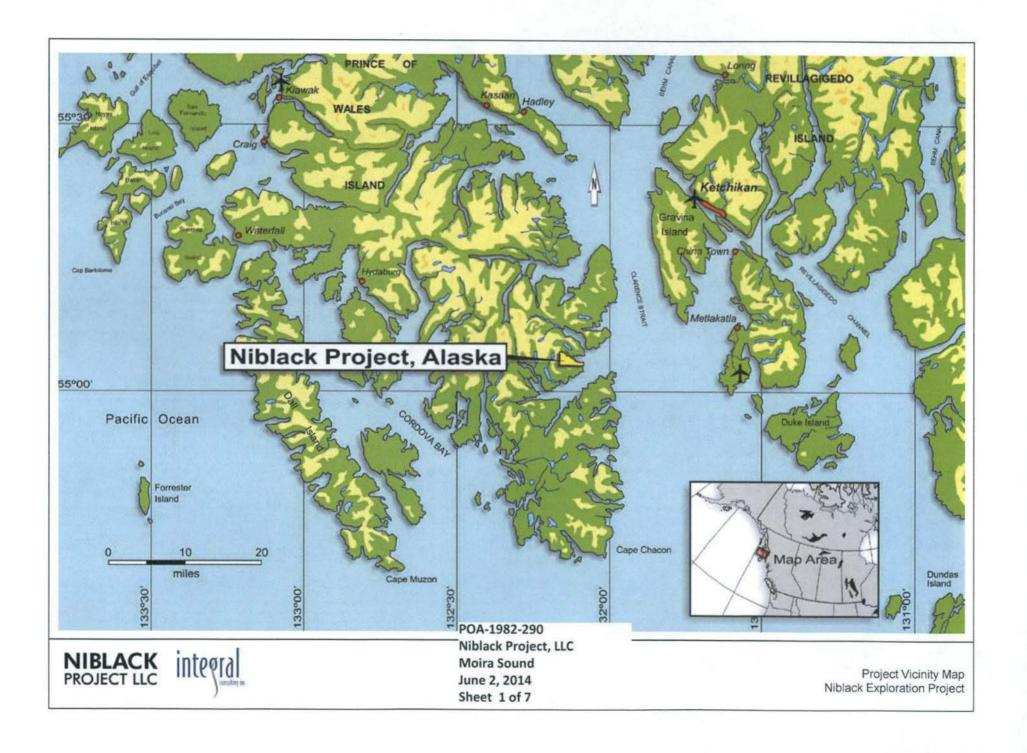
Upon completion of the activity authorized by this permit and any mitigation required by the permit, sign this certification and return it to Ms. Marcia L. Heer at the following address:

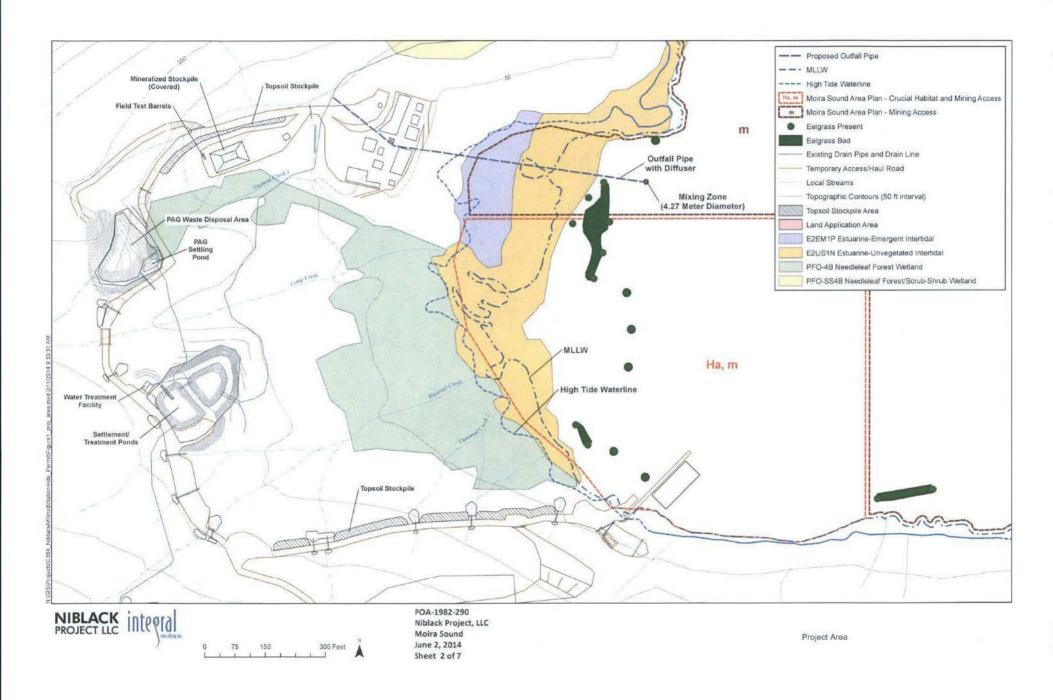
U.S. Army Corps of Engineers Alaska District Regulatory Division Post Office Box 6898 JBER, Alaska 99506-0898

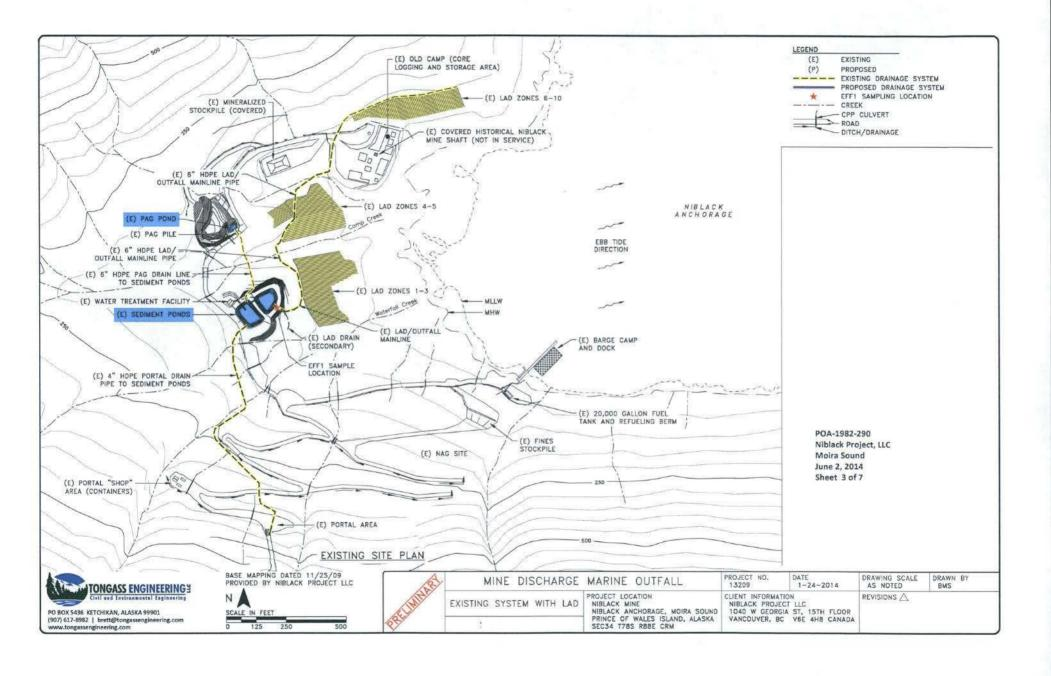
Please note that your permitted activity is subject to a compliance inspection by an U.S. Army Corps of Engineers representative. If you fail to comply with this permit you are subject to permit suspension, modification, or revocation.

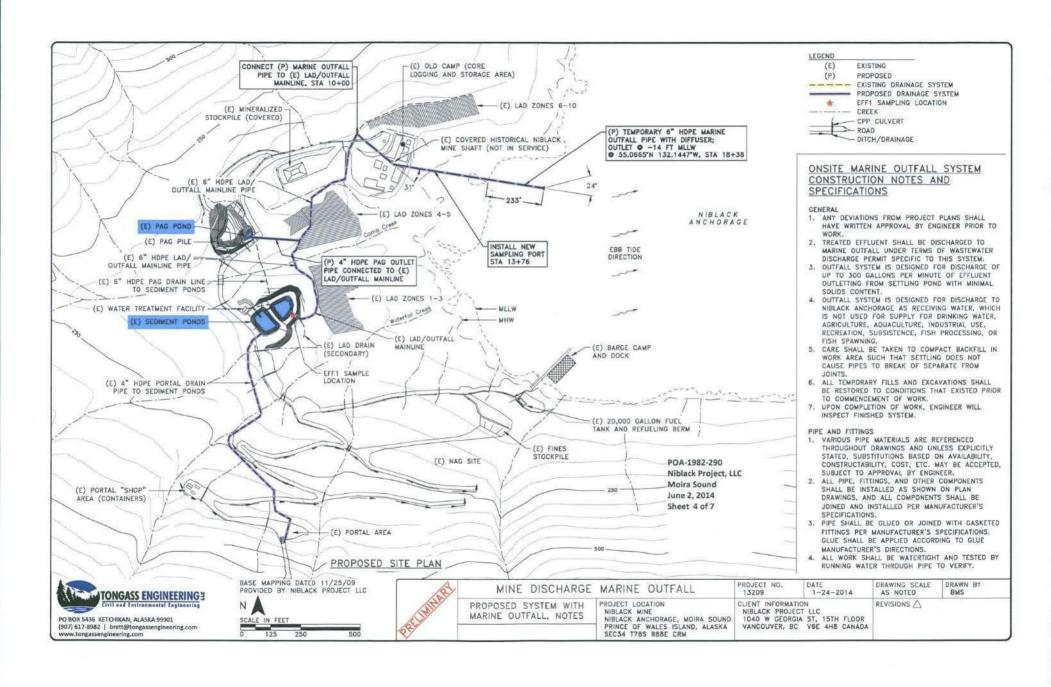
I hereby certify that the work authorized by the above-referenced permit has been completed in accordance with the terms and conditions of the said permit, and required mitigation was completed in accordance with the permit conditions.

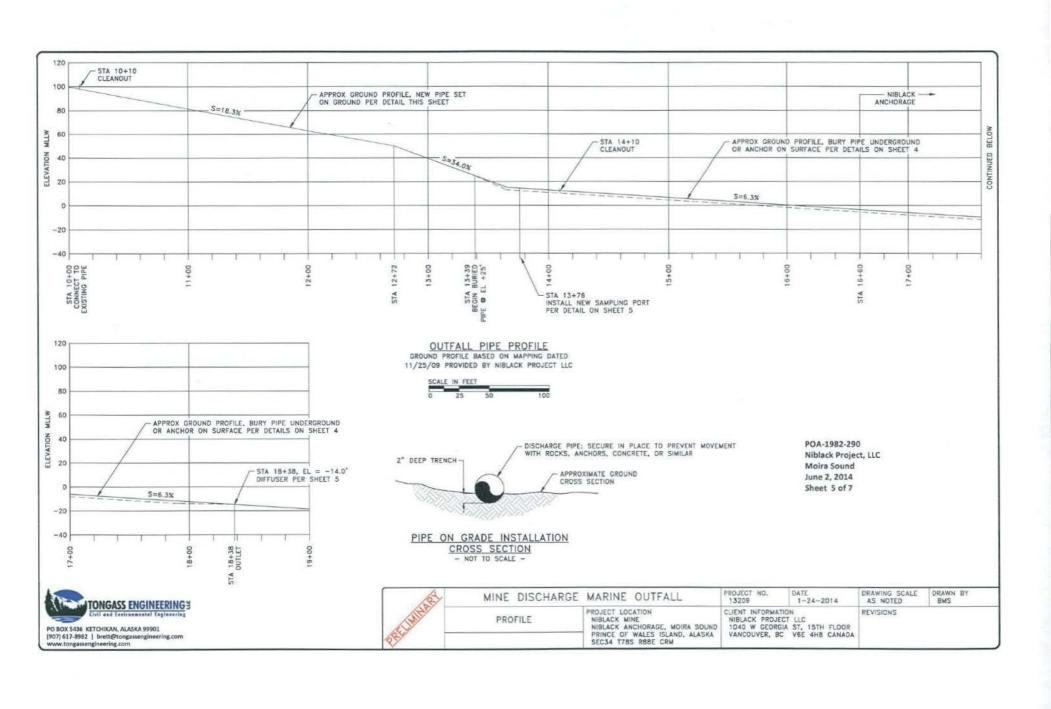
Signature of Permittee	Date	_

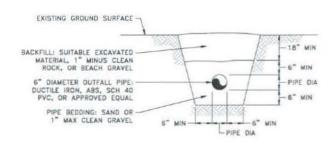






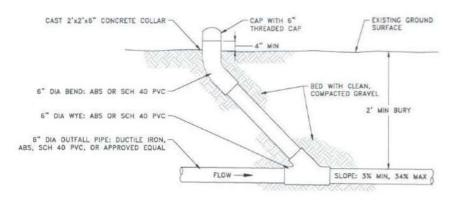




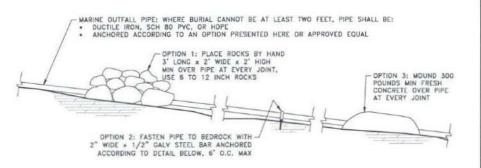


#### BURIED PIPE TRENCH SECTION FROM EL +25' TO EL -6' - NOT TO SCALE :: USE DIMENSIONS -

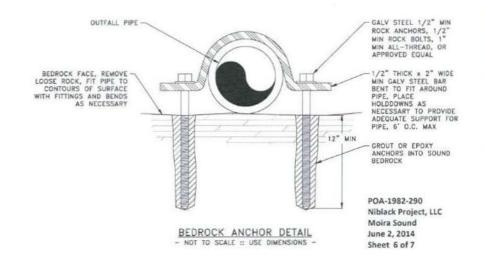
SEE "ALTERNATE ANCHOR DETAILS" THIS SHEET WHERE BURIAL IS NOT POSSIBLE



#### BURIAL AND CLEANOUT DETAIL - NOT TO SCALE :: USE DIMENSIONS -



#### ALTERNATE ANCHOR DETAILS (WHERE BURIAL IS NOT POSSIBLE) - NOT TO SCALE -





PO BOX 5436 KETCHIKAN, ALASKA 99901 (907) 617-8982 | brett@tongassengineering.com www.tongassengineering.com



MINE DISCHARGE MARINE OUTFALL

PIPE BURIAL AND ANCHORAGE DETAILS

PROJECT LOCATION NIBLACK MINE NIBLACK ANCHORAGE, MOIRA SOUND PRINCE OF WALES ISLAND, ALASKA SEC34 T78S R88E CRM

PROJECT NO. DATE 13209 1-24-2014

DRAWING SCALE

AS NOTED

DRAWN BY

BMS

CLIENT INFORMATION NIBLACK PROJECT LLC 1040 W GEORGIA ST, 15TH FLOOR VANCOUVER, BC V6E 4H8 CANADA REVISIONS

# Preliminary Jurisdictional Determination Form

This preliminary .	JD find that there " <i>may be</i>		States on the subjection in the following inform		te that could be	affected by the	proposed
District Office	Anchorage Office	File/ORM #	DA-1982-290		PJD Date	May 16, 2014	1
State AK	City/County Prince	e of Wales Island					
Nearest Waterbody Moira Sound			Name/ Address of		Patrick Smith 1040 W Georgia Street, 15th Floor		
Project Location	Section 34 T	ownship 78 S	Person Vancou Requesting PJD		couver, BC V6E 4H8		
Meridian Cop	per River R	ange 88 E					
USGS Quad Ma	Craig A-1	Latitude 55.06647		Long	itude -132.146	54	w
Subdivision Na Directions to Pr	IPrivate Ro	ad from Barge Landing	g, Moira Sound, Prir	nce of Wales	Island		
Identify (Estim	ate) Amount of Waters in Non-Wetland Waters:	the Review Area St	ream Flow Wat	ne of Any er Bodies or	Table 1	Sound	
480 Line	480 Linear ft 6 inch Width Acres the Site Identified as Section 10 Non-Tidal: Waters:						
	Wetlan	ids	LOCUMENT OF THE PARTY OF THE PA		ı Determination (	Date of	
0.0087	Acres Cowardin			Field Detern	nination	Site Visit:	
	i DATA: Data Review fo uested, appropriately referer	nan - nan amananakkanii naika unasanasa	k all that apply - chec	ked items sh	ould be included	in case file and, wh	iere
The state of the s	ins, plots or plat submitted		applicant/consult	ant: Applica	nt supplied plans ar	nd wetland man	
					nt supplied plans at	to wettaria map	
☐ Data sheets prepared/submitted by or on behalf of the applicant/consultant. ☐ Office concurs with data sheets/delineation report.							
Office does not concur with data sheets/delineation report.							
Data Sheet prepared by the Corps							
Corps navigable waters' study:							
USGS NHD Data.							
USGS 8 and 12 digit HUC maps.							
USDA Natural Resources Conservation Service Soil Survey. Citation:							
☐ National \	Wetlands Inventory map(s	s):					
State/Loc	al Wetland Inventory map	o(s):	20		]		
☐ FEMA/FIR	RM map(s):				1		
☐ 100-year	Floodplain Elevation:						
	phs:						
Aei	rial (Name & Date)	9 Google Earth Aerial					
Other (Name & Date)							
Previous determination(s). File # and date of response letter:							
Other Info	ormation:						

IMPORTANT NOTE: The information recorded on this form has not necessarily been verified by the Corps and should not be relied upon for later jurisdictional determinations.

Marcia F Herr May 16,2014
Signature and Date of Regulatory Project Manager
(REQUIRED)

Signature and Date of Person Requesting Preliminary JD (REQUIRED, unless obtaining the signature is impracticable)

EXPLANATION OF PRELIMINARY AND APPROVED JURISDICTIONAL DETERMINATIONS: 1. The Corps of Engineers believes that there may be jurisdictional waters of the United States on the subject site, and the permit applicant or other affected party who requested this preliminary JD is hereby advised of his or her option to request and obtain an approved jurisdictional determination (JD) for that site. Nevertheless, the permit applicant or other person who requested this preliminary JD has declined to exercise the option to obtain an approved JD in this instance and at this time. 2. In any circumstance where a permit applicant obtains an individual permit, or a Nationwide General Permit (NWP) or other general permit verification requiring "preconstruction notification" (PCN), or requests verification for a nonreporting NWP or other general permit, and the permit applicant has not requested an approved JD for the activity, the permit applicant is hereby made aware of the following: (1) the permit applicant has elected to seek a permit authorization based on a preliminary JD, which does not make an official determination of jurisdictional waters; (2) that the applicant has the option to request an approved JD before accepting the terms and conditions of the permit authorization, and that basing a permit authorization on an approved JD could possibly result in less compensatory mitigation being required or different special conditions; (3) that the applicant has the right to request an individual permit rather than accepting the terms and conditions of the NWP or other general permit authorization; (4) that the applicant can accept a permit authorization and thereby agree to comply with all the terms and conditions of that permit, including whatever mitigation requirements the Corps has determined to be necessary; (5) that undertaking any activity in reliance upon the subject permit authorization without requesting an approved JD constitutes the applicant's acceptance of the use of the preliminary JD, but that either form of JD will be processed as soon as is practicable; (6) accepting a permit authorization (e.g., signing a proffered individual permit) or undertaking any activity in reliance on any form of Corps permit authorization based on a preliminary JD constitutes agreement that all wetlands and other water bodies on the site affected in any way by that activity are jurisdictional waters of the United States, and precludes any challenge to such jurisdiction in any administrative or judicial compliance or enforcement action, or in any administrative appeal or in any Federal court; and (7) whether the applicant elects to use either an approved JD or a preliminary JD, that JD will be processed as soon as is practicable. Further, an approved JD, a proffered individual permit (and all terms and conditions contained therein), or individual permit denial can be administratively appealed pursuant to 33 C.F.R. Part 331, and that in any administrative appeal, jurisdictional issues can be raised (see 33 C.F.R. 331.5(a)(2)). If, during that administrative appeal, it becomes necessary to make an official determination whether CWA jurisdiction exists over a site, or to provide an official delineation of jurisdictional waters on the site, the Corps will provide an approved JD to accomplish that result, as soon as is practicable.



## US Army Corps of Engineers Alaska District

Permit Number:

POA-1982-290

Name of Permittee:

Mr. Patrick Smith, Heatherdale Resources

Date of Issuance:

JUL 28 2014

Upon completion of the activity authorized by this permit and any mitigation required by the permit, sign this certification and return it to Ms. Marcia L. Heer at the following address:

U.S. Army Corps of Engineers Alaska District Regulatory Division Post Office Box 6898 JBER, Alaska 99506-0898

Please note that your permitted activity is subject to a compliance inspection by an U.S. Army Corps of Engineers representative. If you fail to comply with this permit you are subject to permit suspension, modification, or revocation.

I hereby certify that the work authorized by the above-referenced permit has been completed in accordance with the terms and conditions of the said permit, and required mitigation was completed in accordance with the permit conditions.

Signature of Permittee	Date	