

Fairbanks Gold Mining, Inc A subsidiary of Kinross Gold Corp. PO Box 73726 Fairbanks, AK 99707-3726

> Phone: (907) 488-4653 Fax: (907) 490-2290 www.kinross.com

March 12, 2018

Brent Martellaro Division Mining, Land and Water Department of Natural Resources 3700 Airport Way Fairbanks, AK 99709-4699

Subject: 2018 WCHL Clearing and Grubbing for Subbase

Dear Mr. Martellaro,

Fairbanks Gold Mining, Inc. (FGMI) is requesting a modification to our Plan of Operations for the Fort Knox Gold Mine. This modification includes clearing and grubbing 14.4 acres to access subbase material for construction of the Walter Creek Heap Leach pad.

In 2016 FGMI requested to install a temporary spur road. It was subsequently approved (FGMI F20149852POO.5), installed and then reclaimed. We would like to install this road again and eventually submit a plan to integrate it permanently with the Fish Creek road alignment. As of now the spur road will not impact the Fish Creek road. The benefit of this road it to keep as much traffic off the Walter Creek Heap Leach ultimate perimeter road as possible. The fewer vehicles on this road will help mitigate potential damage of the liner system.

Please reference the attached figure.

All organic material will be stockpiled for future reclamation.

There are no wetlands identified in this area.

Please feel free to contact me if you have any further questions at 907-490-6184 or email Jennifer.pyecha@kinross.com

Regards.

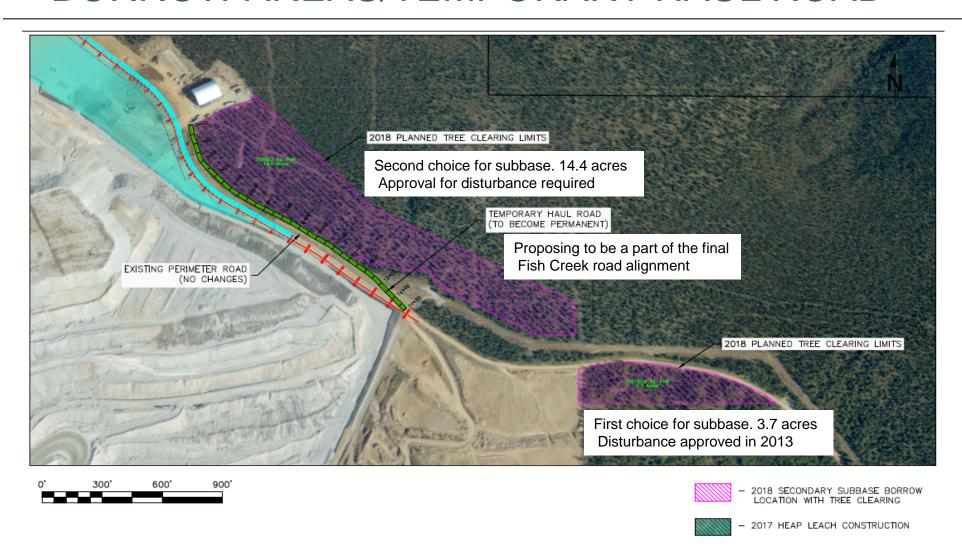
Jennifer Pyecha

Senior Environmental Engineer

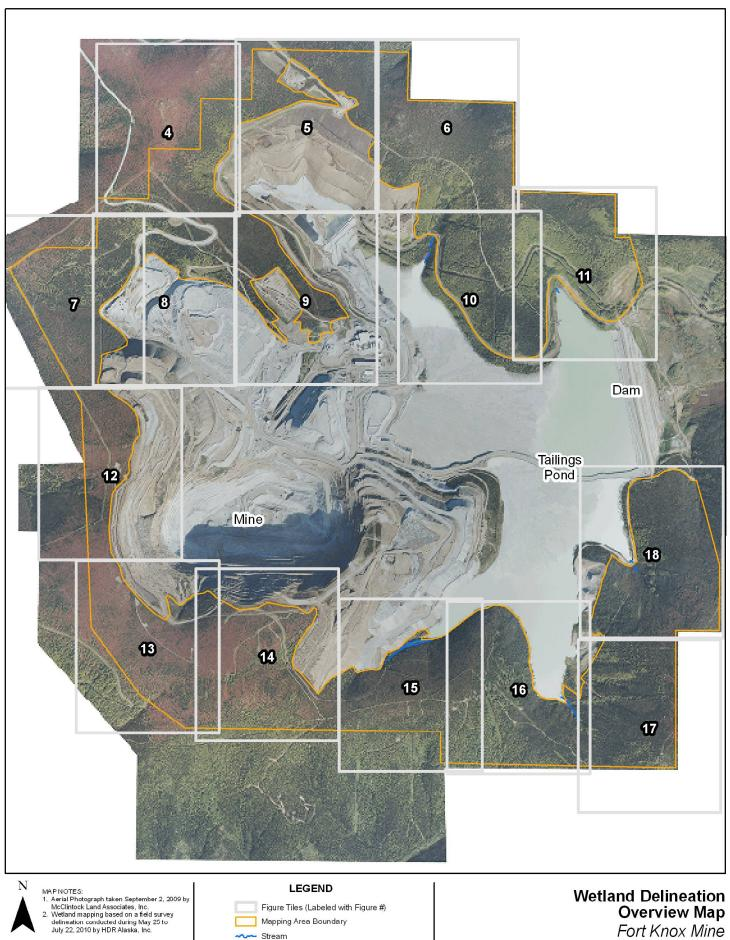
cc: Bartly Kleven, FGMI


Ellen Lyons, ACOE Kyle Moselle, ADNR

BORROW AREAS/TEMPORARY HAUL ROAD










Mapping Area Boundary

Fort Knox Mine Preliminary Jurisdictional Determination Figure 3





GPS Data Collection Sites

Photo Point - Upland

Photo Point - Wetland

Wetland Boundaries

Data Form Site - Upland

Data Form Site - Wetland

Fort Knox Mine Preliminary Jurisdictional Determination Figure 5