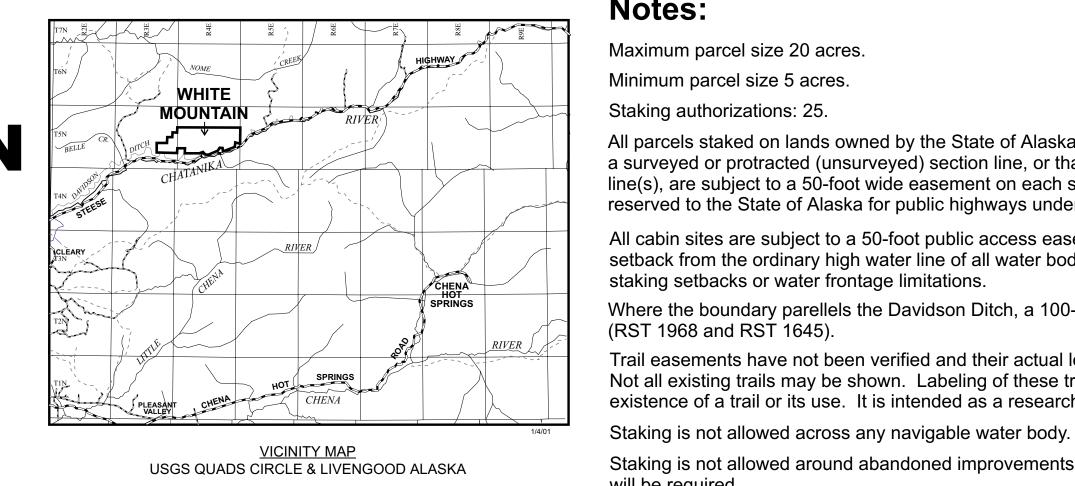


Staking Map WHITE MOUNTAIN

Remote Recreational Cabin Site Area 11117

OFFERING NO. 1 - SUMMER 2001

USGS Quad 1:63,360 Circle A-6, B-6 Livengood A-1, B-1 T. 5 N., R. 3 E. T. 5 N., R. 4 E. Fairbanks Meridian



Notes:

Maximum parcel size 20 acres.

Minimum parcel size 5 acres. Staking authorizations: 25.

All parcels staked on lands owned by the State of Alaska that contain land within 50 feet of a surveyed or protracted (unsurveyed) section line, or that are bisected by such section line(s), are subject to a 50-foot wide easement on each side of the section line, which is reserved to the State of Alaska for public highways under AS 19.10.010.

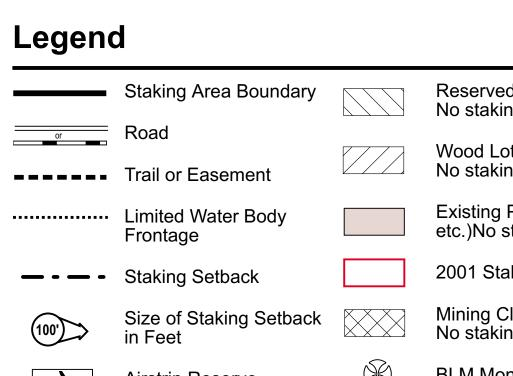
All cabin sites are subject to a 50-foot public access easement and 100-foot building setback from the ordinary high water line of all water bodies. Some waterbodies may have staking setbacks or water frontage limitations.

Where the boundary parellels the Davidson Ditch, a 100-foot staking setback applies (RST 1968 and RST 1645).

Trail easements have not been verified and their actual location may differ on the ground. Not all existing trails may be shown. Labeling of these trails does not guarantee the existence of a trail or its use. It is intended as a research tool.

Staking is not allowed around abandoned improvements or structures. A staking setback


This area is subject to the Fairbanks Northstar Borough platting authority.



Reserved Use Area No staking in this area Wood Lot Reserve No staking in this area Existing Parcel (ASLS,USS, etc.)No staking in this area

2001 Staked Parcels Mining Claims No staking in this area

Airstrip Reserve No staking in this area State Survey Monument



APPROXIMATE MEAN DECLINATION, 1954 SCALE 1" = 2000' 1 Meter = 3.2808333 US feet, 1 US acre = 0.4047 Hectares

Survey Control Monument