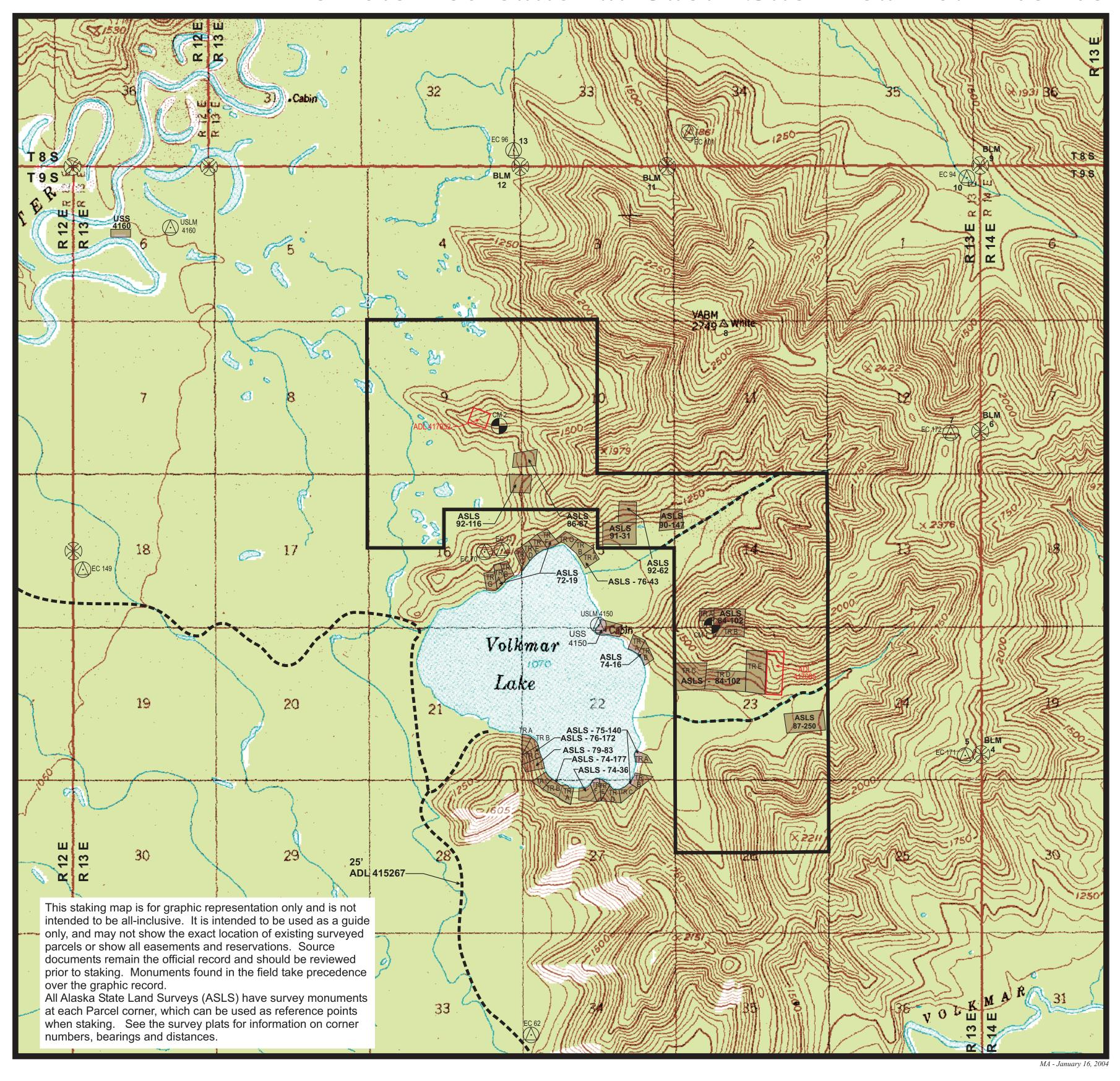
Staking Map: VOLKMAR LAKE

Remote Recreational Cabin Site Area No. 1103103



USGS QUAD 1:63,360 Big Delta A-3 T. 9 S., R. 13 E. Fairbanks Meridian

Notes:

Maximum parcel size 20 acres.

Minimum parcel size 5 acres.

Staking authorizations: 20

Staking period: September 12, 2003 to January 12, 2004 All parcels staked on lands owned by the State of Alaska that contain land within 50 feet of a surveyed or protracted (unsurveyed) section line, or that are bisected by such section line(s), are subject to a 50-foot wide easement on each side of the section line, which is reserved to the State of Alaska for public highways under AS 19.10.010.

All parcels are subject to a 50-foot public access easement and 100-foot building setback from the ordinary high water line of all water bodies. Some water bodies may have staking setbacks or water frontage limitations.

Trail easements have not been verified and their actual location may differ on the ground. Not all existing trails may be shown. Labeling of these trails does not guarantee the existence of a trail or its use. It is intended as a research tool.

Staking is not allowed across any navigable water body. Staking is not allowed around unauthorized improvements; a staking setback is required. A staking setback is required around airstrips used by the public

Parcels along Volkmar Lake do not have lot line easements. There is a 10' Public access easement along the shore. Check survey plats for additional information. This area is subject to the State of Alaska platting authority.

Legend

Staking Area Boundary

Trail or Easement

Road

Limited Water Body Frontage

(100')

Staking Setback Size of Staking Setback in Feet

+

No staking in this area Reserved Use Area

Airstrip Reserve

No staking in this area

No staking in this area

Wood Lot Reserve



Existing Parcel (ASLS, USS, etc.) No staking in this area



Mining Claims No staking in this area



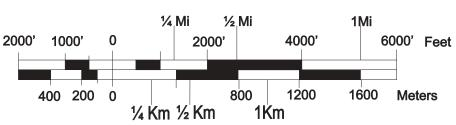
BLM Monument of Record

State Survey Monument

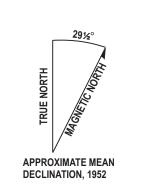


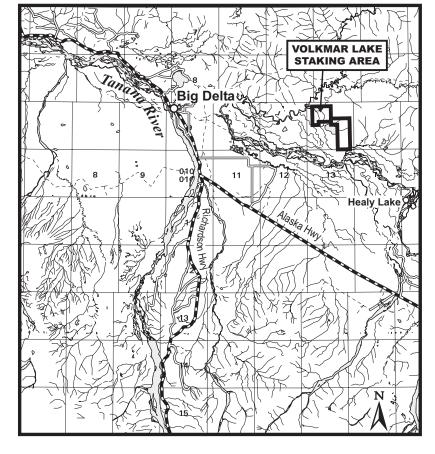


Survey Control Monument



SCALE 1" = 2000' 1 Meter = 3.2808333 US feet, 1 US acre = 0.4047 Hectares





VICINITY MAP USGS QUAD FAIRBANKS, ALASKA

Location	GPS Coordinates (LAT/LONG) NAD 1927
CM-1	64° 07' 41.44" North
Control Monument (CM 1)	145° 08' 56.65" West
CM-2	64° 08' 50.87" North
Control Monument (CM 2)	145° 11' 47.07" West
NW Corner of Sec 06 (BLM Monument)	64° 10' 15.65" North
Township 009S Range 013E FM	145° 17' 14.32" West

For additional GPS coordinates see staking packet.