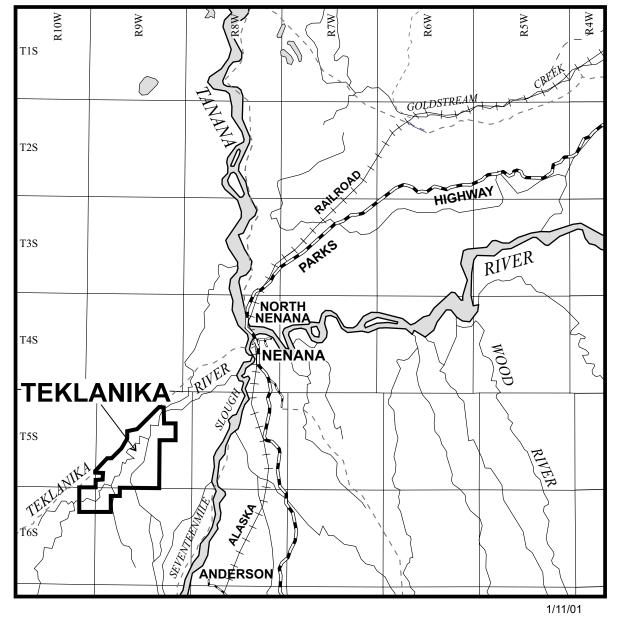


Staking Map TEKLANIKA

Remote Recreational Cabin Site Area 11118

OFFERING NO. 1 - SUMMER 2001

USGS Quad 1:63,360 Fairbanks B-5, C-5 T. 5 S., R. 9 W. T. 6 S., R. 9 W. T. 6 S., R. 10 W. Fairbanks Meridian



VICINITY MAP

USGS QUAD FAIRBANKS ALASKA

Notes:

Maximum parcel size 20 acres. Minimum parcel size 5 acres.

Staking authorizations: 20.

Staking period 8:00 am, September 8, 2001 through 5:00 pm, November 6, 2001.

Parcels no larger than 5 acres will be allowed within 1000 feet from the Teklanika or Nenana Rivers. Larger parcels (up to 20 acres) can be staked 1000 feet beyond the river.

All parcels staked on lands owned by the State of Alaska that contain land within 50 feet of a surveyed or protracted (unsurveyed) section line, or that are bisected by such section line(s), are subject to a 50-foot wide easement on each side of the section line, which is reserved to the State of Alaska for public highways under AS 19.10.010.

All cabin sites are subject to a 50-foot public access easement and 100-foot building setback from the ordinary high water line of all water bodies. Some waterbodies may have staking setbacks or water frontage limitations.

All waterbodies shown on this map are subject to limited water body frontage. The Nenana-Kantishna Trail is subject to a 50-foot wide staking setback on each side of the centerline.

Trail easements have not been verified and their actual location may differ on the ground. Not all existing trails may be shown. Labeling of these trails does not guarantee the existence of a trail or its use. It is intended as a research tool. Staking is not allowed across any navigable water body.

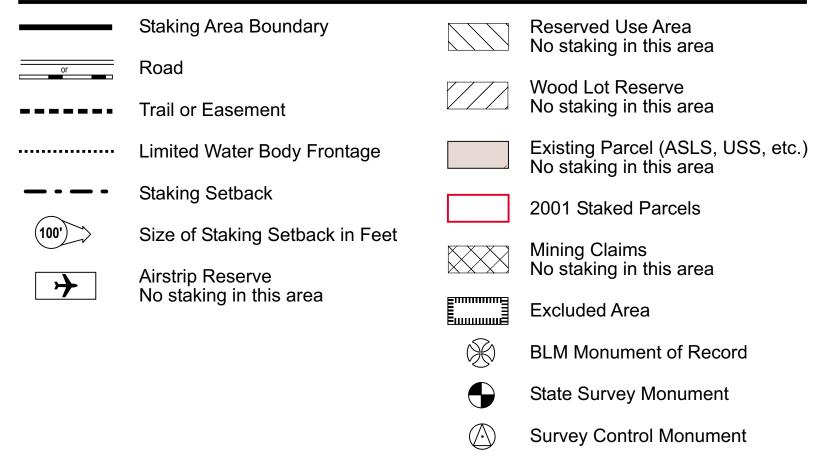
Staking is not allowed around abandoned improvements or structures. A staking

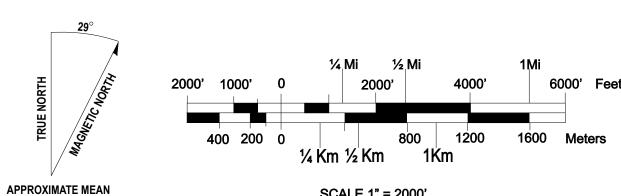
setback will be required.

This area is subject to the State of Alaska platting authority.

Legend

DECLINATION, 1950





SCALE 1" = 2000' 1 Meter = 3.2808333 US feet, 1 US acre = 0.4047 Hectares

MA - July 16, 2002