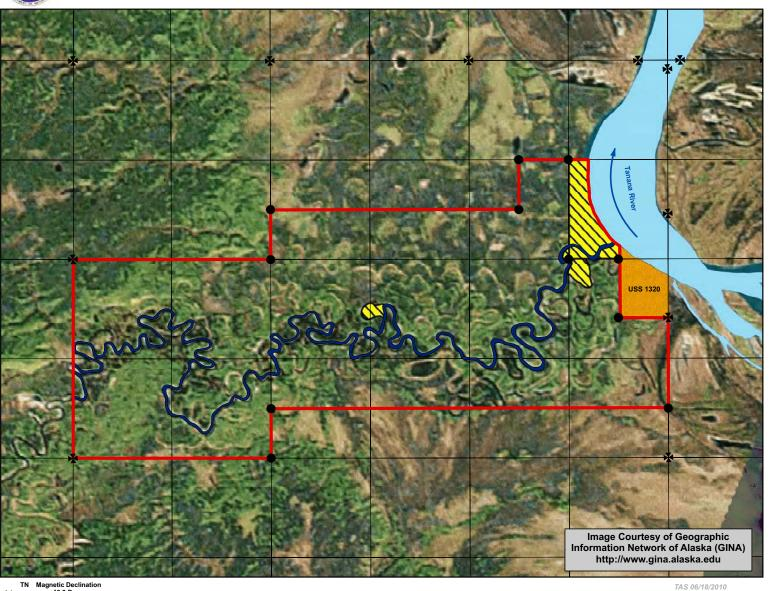
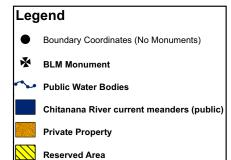


# **Boundary Coordinate Diagram: Redlands RRCS**





## USGS QUADS 1:63,360

Staking Area

### Kantishna D-4

Redlands\_BCD\_Map.mxd

#### Township 1 North, Range 20 West, Fairbanks Meridian

This staking map is for graphic representation only. It is intended to be used as a guide only and may not show the exact location of existing surveyed parcels or show all easements and reservations. Source documents remain the official record and should be reviewed prior to staking

Maximum parcel size: 20 acres Staking authorizations: 40 Minimum parcel size: 5 acres Staking period: July 16, 2010 to January 31, 2011

- 1. All parcels staked on land owned by the State of Asiack that contain land within 50 feet of a surveyed or protracted (unsurveyed) section line, are subject to a 50-foot wide essement on each side of the section line, which is reserved to the State of Asias for public highways under AS 19.10.010. Parcels may not be staked over a surveyed section line.

  2. Parcels may not be staked across any public or navigable water body. Parcels are subject to a continuous 50-foot public access essement upland from and along the ordinary high water mark.

- ordinary high water mark.

  3. Parcels are subject to a 100-foot building setback from the ordinary high water mark of all water bodies determined to be public or navigable. Some water bodies may also have staking setbacks or water frontage limitations.

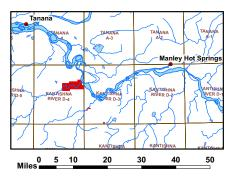
  4. A staking setback is required from unauthorized improvements.

  5. A staking setback is required from interting used by the public.

  6. Most surveys (i.e. ASLS, USS) have survey monuments at each corner, which can be used as reference points and common conners when staking. See the survey plats for information on monument corner numbers, bearings, and distances. Monuments bound in the field take precedence over the graphic record.
- precedence over the graphic record.

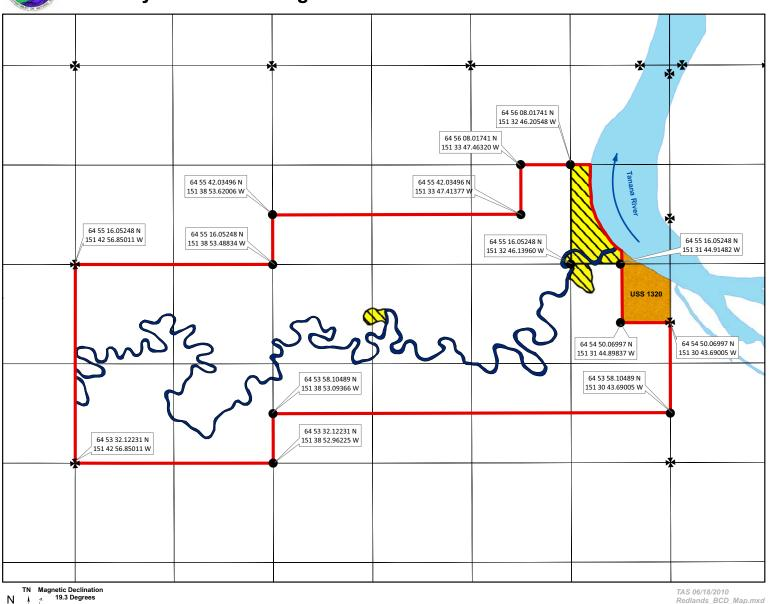
  7. There are public access easements along most ASLS boundaries. Check the survey plats for additional information.


  8. Trail easements have not been verified and their actual location may differ on the
- main exhelients size in to been retining and and net actual could may be ground. Labeling of a trail easement does not guarantee the existence of a trail.
   9. Unauditive and the size of the size of





# **Boundary Coordinate Diagram: Redlands RRCS**





### USGS QUADS 1:63,360 Kantishna D-4

Township 1 North, Range 20 West, Fairbanks Meridian

This staking map is for graphic representation only. It is intended to be used as a guide only and may not show the exact location of existing surveyed parcels or show all easements and reservations. Source documents remain the official record and should be reviewed prior to staking

Maximum parcel size: 20 acres Staking authorizations: 40 Minimum parcel size: 5 acres Staking period: July 16, 2010 to January 31, 2011

- 1. All parcels staked on land owned by the State of Alaska that contain land within 50 feet of a surveyed or protracted (unsurveyed) section line, are subject to a 50-foot wide easement on each side of the section line, which is reserved to the State of Alaska for public highways under AS 19.10.010. Parcels may not be staked over a surveyed section line.

  2. Parcels may not be tasked across any public or navigable water body. Parcels are subject to a continous 50-foot public access easement upland from and along the ordinary high water mat.

- ordinary high water mark.

  3. Parcels are subject to a 100-foot building setback from the ordinary high water mark of all water bodies determined to be public or navigable. Some water bodies may also have staking setbacks or water frontage limitations.

  4. A staking setback is required from unauthorized improvements.

  5. A staking setback is required from interting used by the public.

  6. Most surveys (i.e. ASLS, USS) have survey monuments at each corner, which can be used as reference points and common conners when staking. See the survey plats for information on monument corner numbers, bearings, and distances. Monuments bound in the field take precedence over the graphic record.
- precedence over the graphic record.

  7. There are public access easements along most ASLS boundaries. Check the survey plats for additional information.

  8. Trail easements have not been verified and their actual location may differ on the
- ground. Labeling of a trail easement does not guarantee the existence of a trail.

  9. Unauthorized airstrips are not maintained by the Department of Natural Resources.
- Use of airstrips on state land that are not authorized is at your own risk.

  10. See the general staking instructions and area-specific supplemental staking instructions for additional information.

