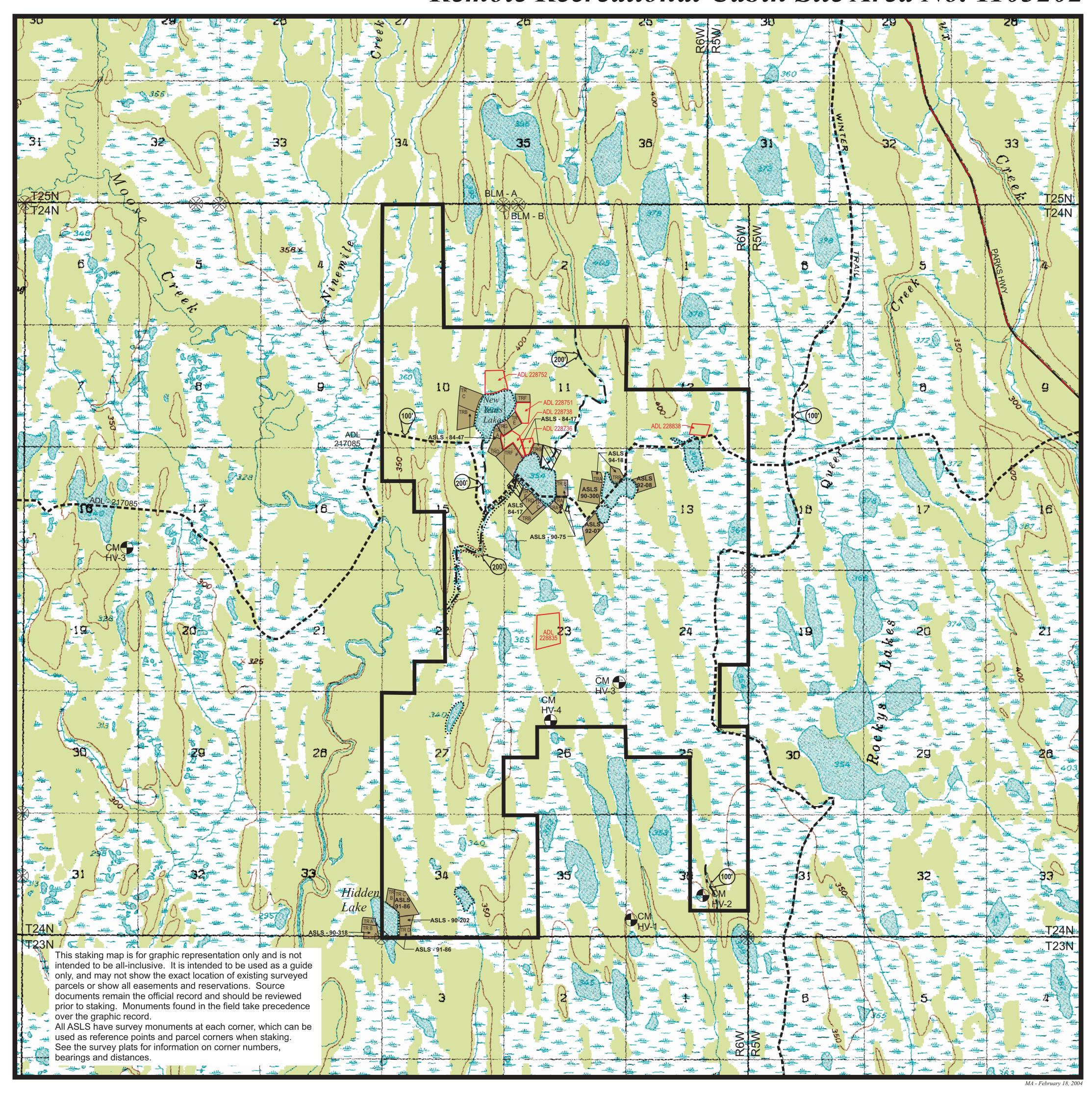
## Staking Map: NINEMILE

Remote Recreational Cabin Site Area No. 1103202



USGS QUAD 1:63,360 Talkeetna A-1 T. 24 N., R. 6 W. Seward Meridian

## Notes:

Maximum parcel size 20 acres.

Minimum parcel size 10 acres.

Staking authorizations: 20

Staking period: September 12, 2003 to January 12, 2004

All parcels staked on lands owned by the State of Alaska that contain land within 50 feet of a surveyed or protracted (unsurveyed) section line, or that are bisected by such section line(s), are subject to a 50-foot wide easement on each side of the section line, which is reserved to the State of Alaska for public highways under AS 19.10.010.

All parcels are subject to a 50-foot public access easement and 100-foot building setback from the ordinary high water line of all water bodies. Some water bodies may have staking setbacks or water frontage limitations.

Trail easements have not been verified and their actual location may differ on the ground. Not all existing trails may be shown. Labeling of these trails does not guarantee the existence of a trail or its use. It is intended as a research tool.

Staking is not allowed across any public or navigable water body.

Staking is not allowed around unauthorized improvements; a staking setback is required. A staking setback is required around airstrips used by the public.

ADL 217085 has a 200' easement. A 100' staking setback from the centerline will be maintained on either side.

There is a 200' staking setback from the ordinary high water mark of the tributaries of Moose Creek.

There are access easements along most parcel boundaries. Check the survey plats for additional information.

No staking is allowed in the reserved use areas on the unnamed lake in the NW 1/4. See the Supplemental Instructions for more detailed information.

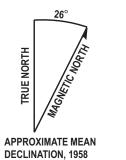
This area is subject to the Matanuska-Susitna Borough platting authority.

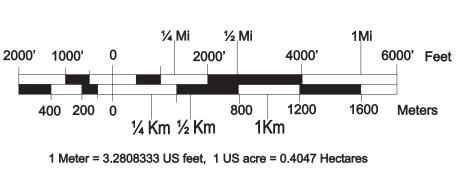
## Legend

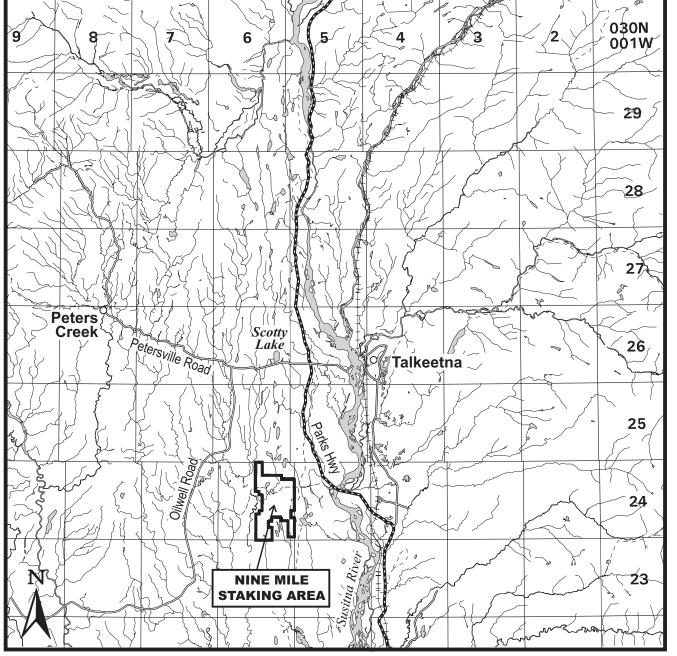
Reserved Use Area Staking Area Boundary No staking in this area Wood Lot Reserve No staking in this area Trail or Easement Existing Parcel (ASLS, USS, etc.) Limited Water Body Frontage No staking in this area Staking Setback Mining Claims (100') No staking in this area Size of Staking Setback in Feet **BLM Monument of Record** Airstrip Reserve No staking in this area + State Survey Monument Survey Control Monument

<u>Location</u>	GPS Coordinates (LAT/LONG) NAD 1927
Control Monument HV-2	62° 07' 28.52" North
Township 24N Range 6W SM	150° 17' 08.12" West
Control Monument HV-3	62° 08' 55.93" North
Township 24N Range 6W SM	150° 18' 22.43" West
Control Monument HV-4	62° 08' 44.24" North
Township 24N Range 6W SM	150° 19' 26.64" West

For additional GPS coordinates see staking packet.







VICINITY MAP
USGS Quad Talkeetna, ALASKA