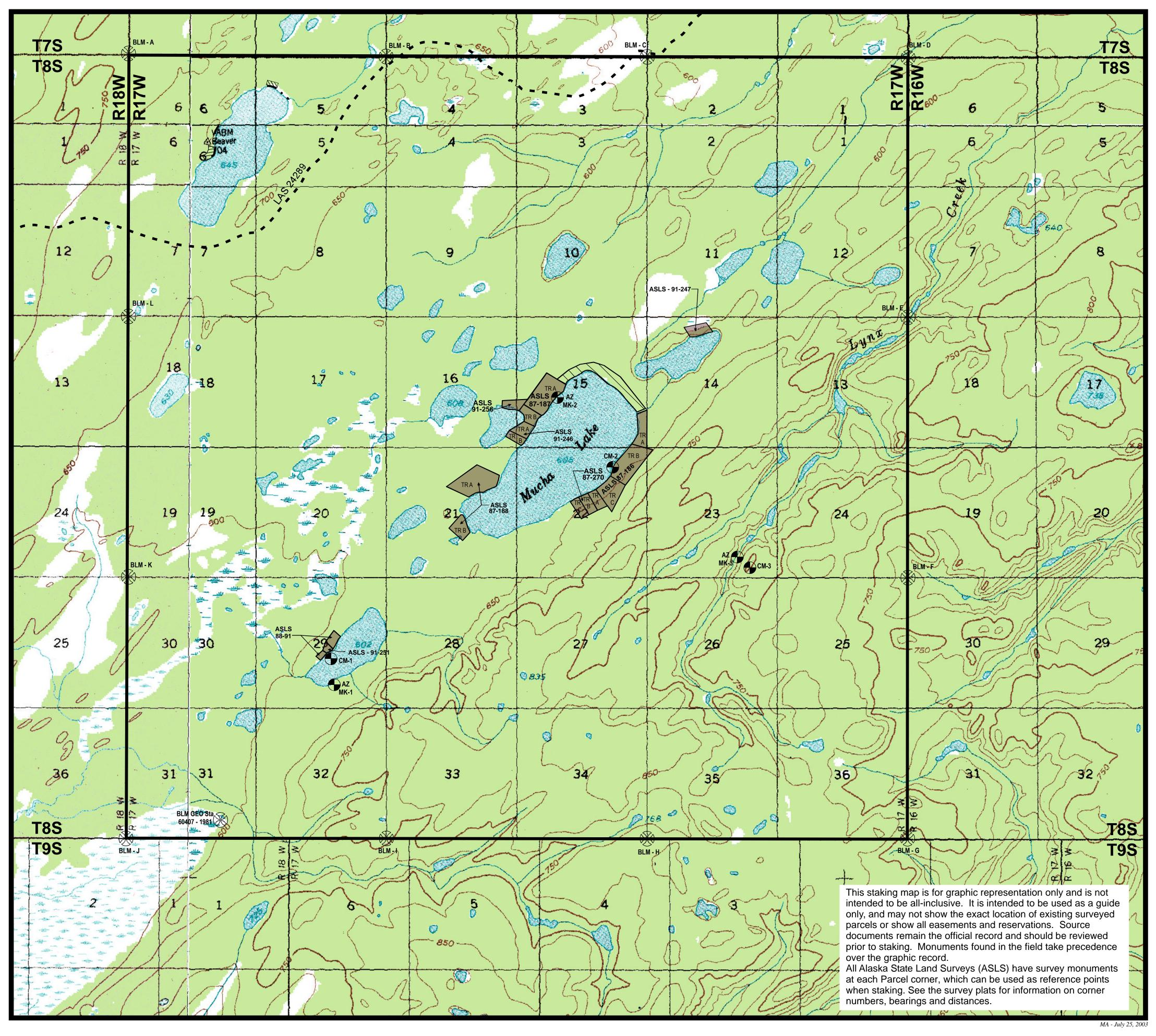
## Staking Map: MUCHA LAKE II

Remote Recreational Cabin Site Area No. 113101



**USGS QUAD 1:63,360** Kantishna River A-2, A-3, B-2, B-3 T. 8 S., R. 17 W.

## Notes:

Maximum parcel size 20 acres.

Minimum parcel size 5 acres. Staking authorizations: 75

Staking period: September 12,2003 to January 12, 2004

All parcels staked on lands owned by the State of Alaska that contain land within 50 feet of a surveyed or protracted (unsurveyed) section line, or that are bisected by such section line(s), are subject to a 50-foot wide easement on each side of the section line, which is reserved to the State of Alaska for public highways under AS 19.10.010.

Parcels are subject to a 50-foot public access easement and 100-foot building setback from the ordinary high water line of all water bodies. Some water bodies may have staking setbacks or water frontage limitations.

Trail easements have not been verified and their actual location may differ on the ground. Not all existing trails may be shown. Labeling of these trails does not guarantee the existence of a trail or its use. It is intended as a research tool.

Staking is not allowed across any public or navigable water body.

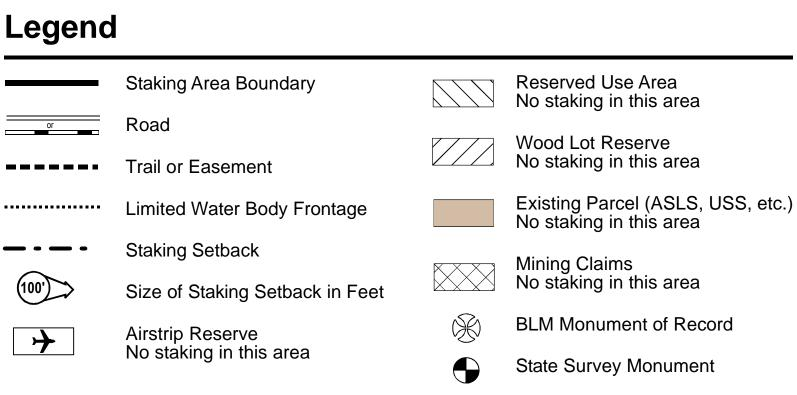
Staking is not allowed around unauthorized improvements; a staking setback is required. A staking setback is required around airstrips used by the public.

There are access easements along most parcel boundaries. Check the survey plats for

additional information. The public use area at the north end of Mucha Lake (500 feet wide by 3800 feet long) Is

excluded from staking. The public use areas on the north and west banks of unnamed lake on sections 5, 6, & 7

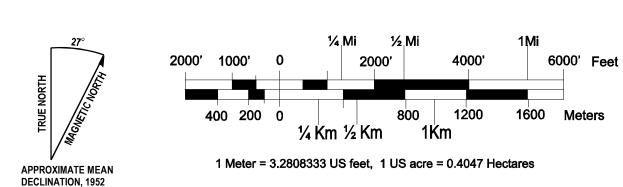
(100' x 300') are excluded from staking. This area is subject to the Denali Borough platting authority.

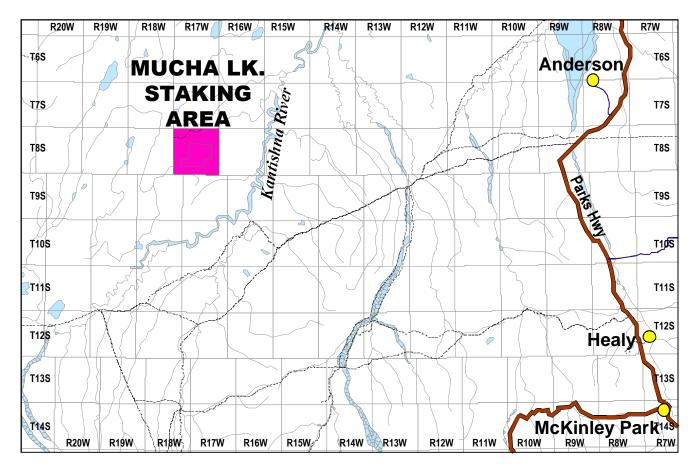


**Survey Control Monument** 

Location	GPS Coordinates (LAT/LONG) NAD 1927
CM - 1	64° 11' 30.223" North
Township 8S Range 17W FM	150° 57' 50.315" West
CM - 1 AZ. MK	64° 11' 17.610" North
Township 8S Range 17W FM	150° 57' 43.93" West
CM - 2	64° 12' 44.944" North
Township 8S Range 17W FM	150° 53' 31.332" West
CM - 2 AZ. MK	64° 13' 14.311" North
Township 8S Range 17W FM	150° 54' 16.722" West
CM - 3	64° 12' 02.965" North
Township 8S Range 17W FM	150° 51' 31.905" West
CM – 3 AZ. MK	64° 12' 06.829" North
Township 8S Range 17W FM	150° 54' 41.267" West

For additional GPS coordinates see staking packet.





**VICINITY MAP** USGS QUAD KANTISHNA ALASKA