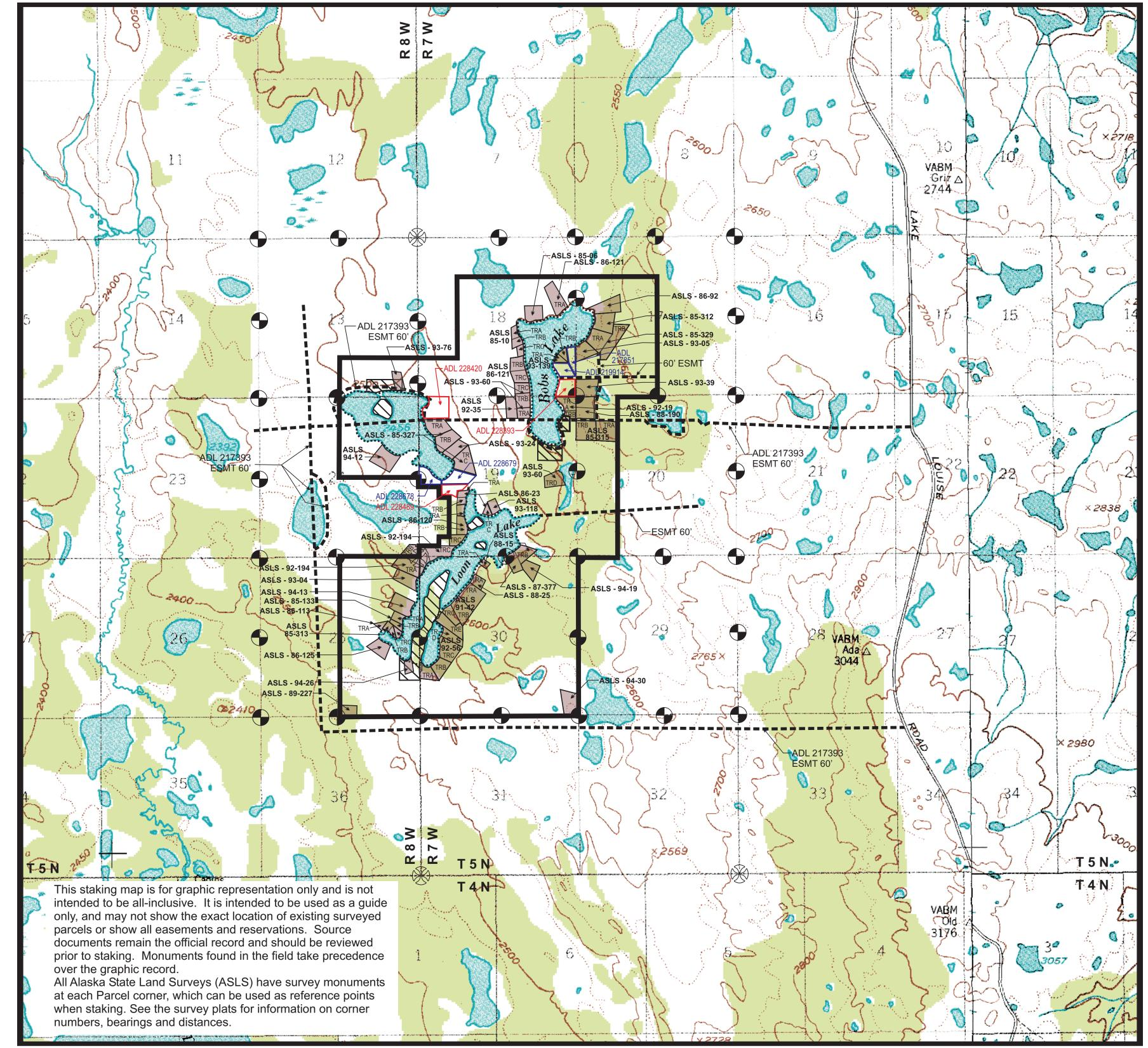
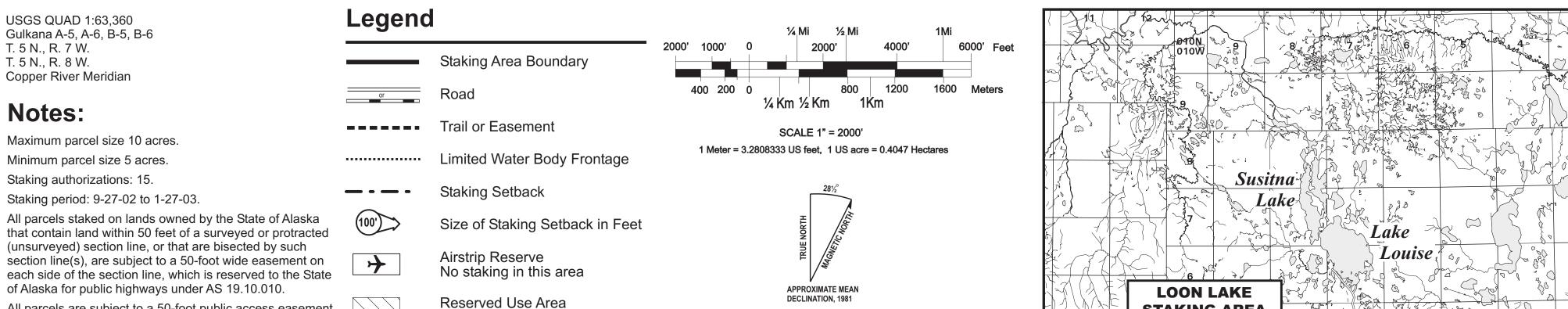
Staking Map: LOON LAKE

Remote Recreational Cabin Site Area No. 11104



MA - December 17, 2003



All parcels are subject to a 50-foot public access easement and 100-foot building setback from the ordinary high water line of all water bodies. Some water bodies may have staking setbacks or water frontage limitations.

Trail easements have not been verified and their actual location may differ on the ground. Not all existing trails may be shown. Labeling of these trails does not guarantee the existence of a trail or its use. It is intended as a research tool.

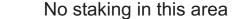
Staking is not allowed across any navigable water body.

Staking is not allowed around abandoned or unauthorized improvements, including structures or airstrips; a staking setback is required.

There are access easements along most parcel boundaries. Check the survey plats for additional information.

Staking will not be allowed over surveyed section lines. Reserved use areas are public recreation sites.

This area is subject to the State of Alaska platting authority.





Existing Parcel (ASLS, USS, etc.) No staking in this area



()

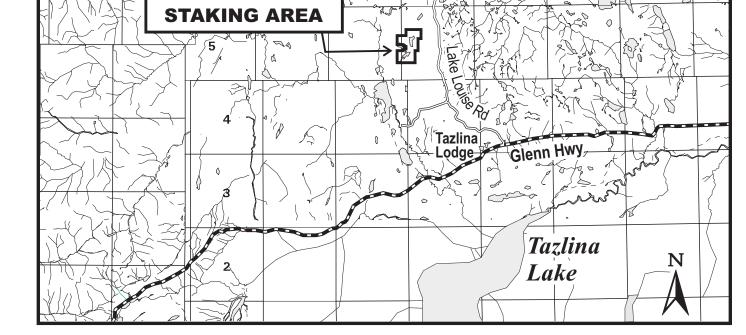
 \bigcirc

Mining Claims No staking in this area

BLM Monument of Record



Survey Control Monument



VICINITY MAP USGS QUAD GULKANA ALASKA