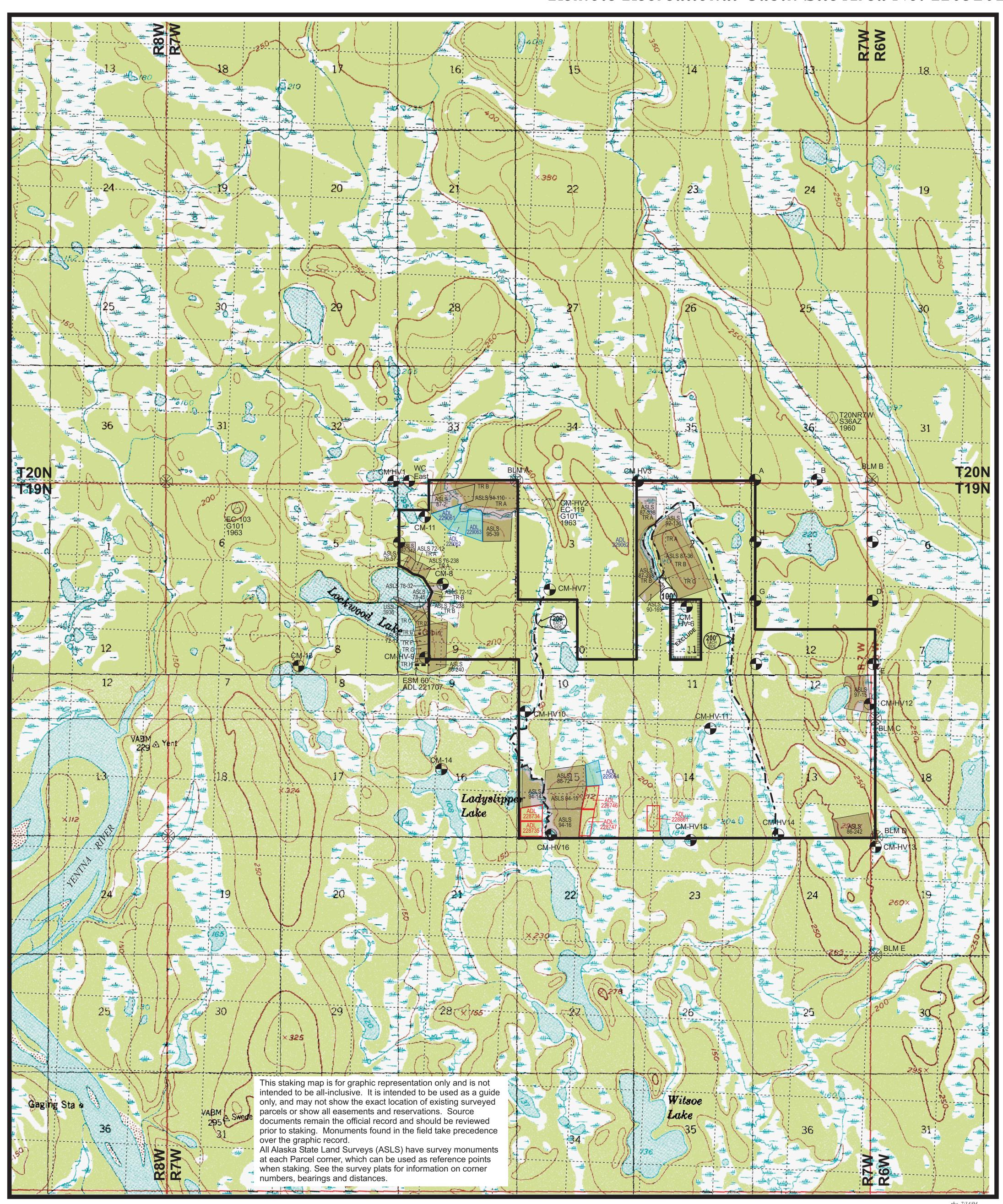
Southcentral Region OFFERING NO. 3 - SUMMER 2003

Staking Map: LOCKWOOD LAKE

Remote Recreational Cabin Site Area No. 1103201



USGS Quad 1:63,360 Tyonek C-2 & D-2 T. 19 N., R. 7 W. Seward Meridian

Notes:

Maximum parcel size 20 acres.

Minimum parcel size 10 acres.
Staking Authorizations: 14

Staking Authorizations: 14
Staking Period: September 12, 2003 to January 12, 2004

All parcels staked on lands owned by the State of Alaska that contain land within 50 feet of a surveyed or protracted (unsurveyed) section line, or that are bisected by such section line(s), are subject to a 50-foot wide easement on each side of the section line, which is reserved to the State of Alaska for public highways under AS 19.10.010.

Parcels are subject to a 50-foot public access easement along the ordinary high water line of all water bodies. Some water bodies may have staking setbacks or water frontage limitations.

No further staking is allowed on Lockwood Lake. A 500-foot staking setback is required.

Trail easements have not been verified and their actual location may differ on the ground. Not all existing trails may be shown. Labeling of these trails does not guarantee the existence of a trail or its use. It is intended as a research tool.

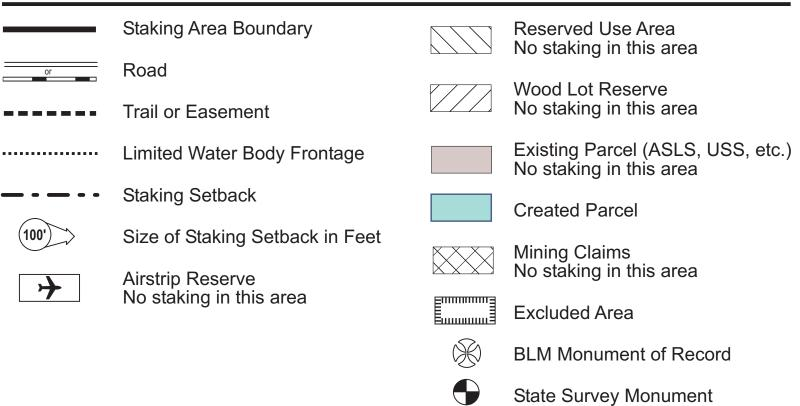
Staking is not allowed across any public or navigable water body.

Staking is not allowed around unauthorized improvements; A staking setback is required. A staking setback is required around airstrips used by the public.

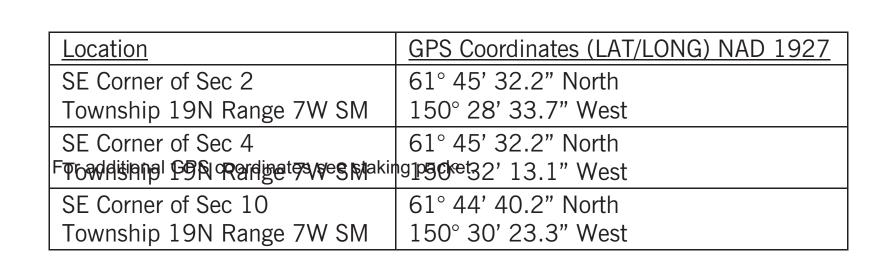
Check the survey plats for additional information.

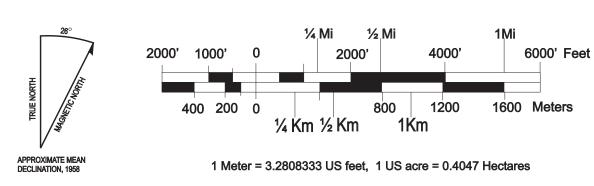
This area is subject to Matanuska-Susitna Borough platting authority.

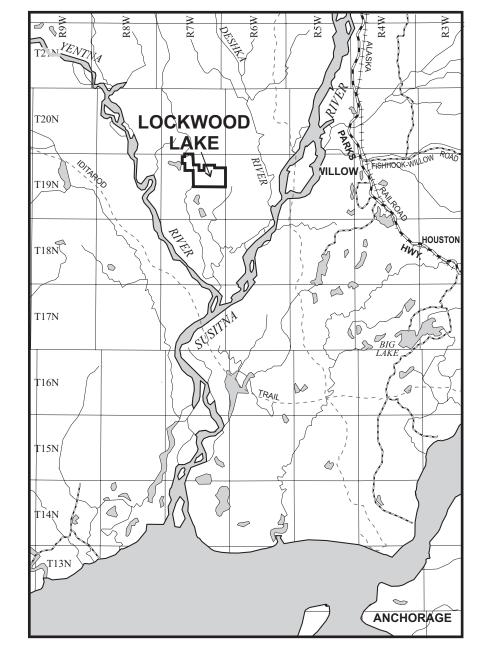
Legend



Survey Control Monument







VICINITY MAP
USGS QUAD TYONEK ALASKA