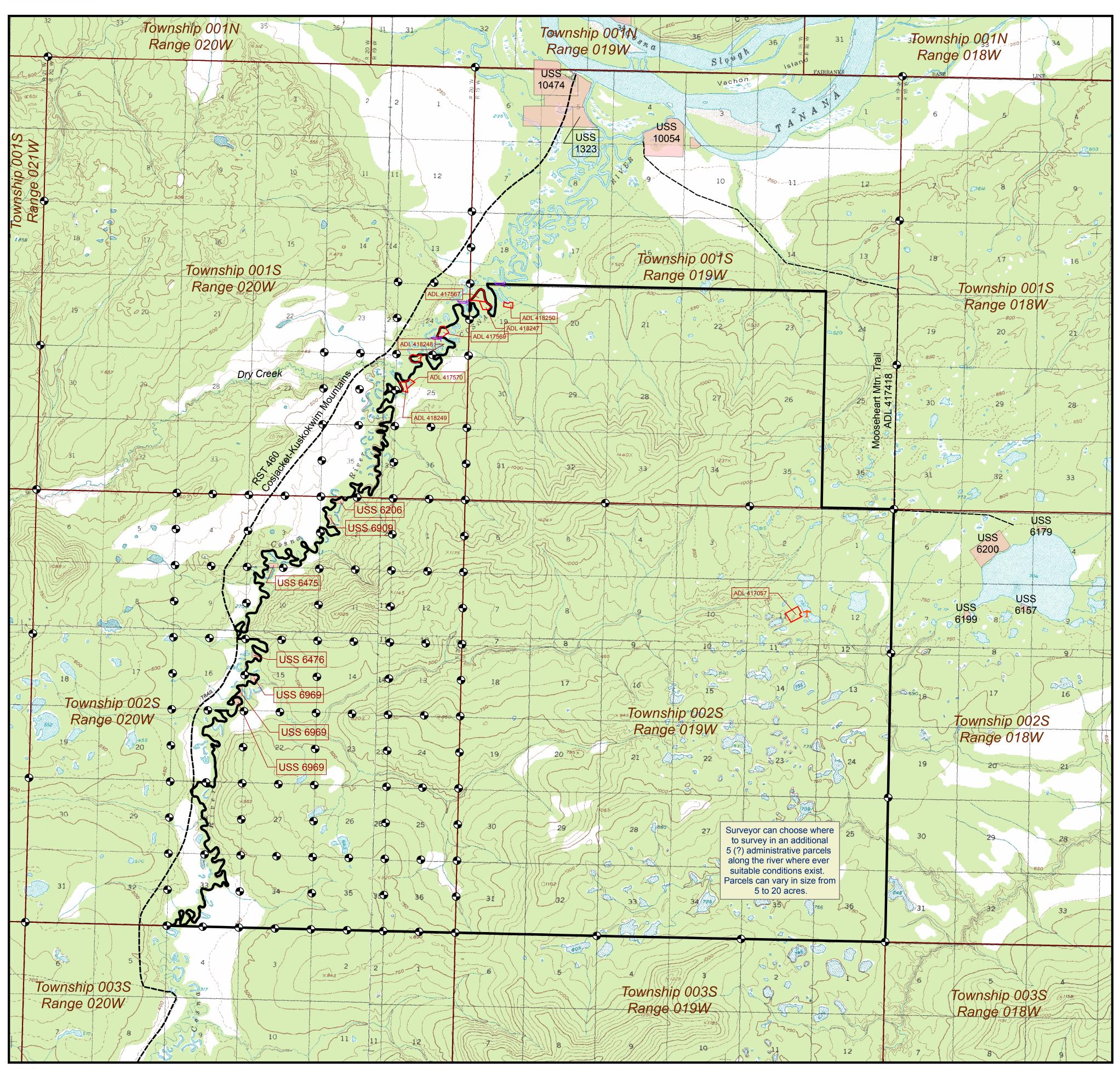
Northern Region 2005 OFFERING No. 5



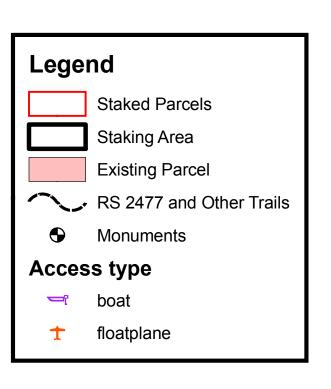
Staking Map: Cosna

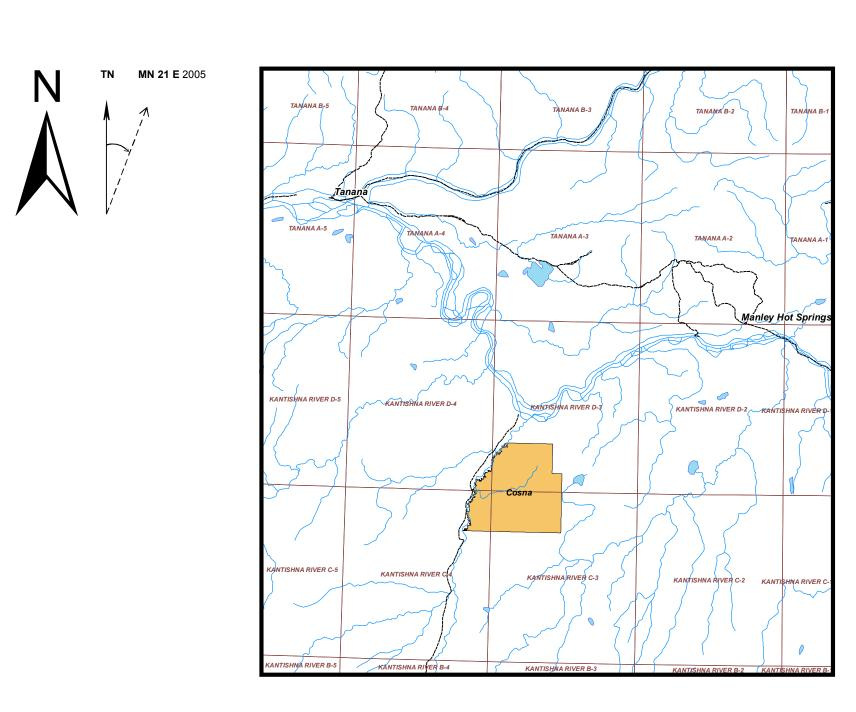
Remote Recreational Cabin Sites Staking Area No. 1105103



USGS QUADS 1:63,360 Kantishna River C-3, C-4, D-3, D-4 T1S R19W, T1S R20W, T2S R19W, T2S R20W, Fairbanks Meridian This staking map is for graphic representation only. It is intended to be used as a guide only and may not show the exact location of existing surveyed parcels or show all easements and reservations. Source documents remain the official record and should be reviewed prior to staking. Notes: Maximum parcel size: 20 acres Minimum parcel size: 5 acres Staking authorizations: 45 Staking period: August 26, 2005 to January 30, 2006 1. All parcels staked on land owned by the State of Alaska that contain land within 50 feet of a surveyed or protracted (unsurveyed) section line, are subject to a 50-foot wide easement on each side of the section line, which is reserved to the State of Alaska for public highways under AS 19.10.010. Parcels may not be staked over a surveyed section line. 2. Parcels may not be staked across any public or navigable water body. Parcels are subject to a 50-foot public access easement along the ordinary high water mark. 3. Parcels subject to a 100-foot building setback from the ordinary high water mark of all water bodies. Some water bodies may also have staking setbacks or water frontage limitations. 4. A staking setback is required from unauthorized improvements. 5. A staking setback is required from airstrips used by the public. 6. Most surveys (i.e. ASLS, USS) have survey monuments at each corner, which can be used as reference points and common corners when staking. See the survey plats for information on monument corner numbers, bearings, and distances. Monuments found in the field take precedence over the graphic record. 7. There are public access easements along most ASLS boundaries. Check the survey plats for additional information. 8. Trail easements have not been verified and their actual location may differ on the ground. Labeling of a trail easement does not guarantee the existence of a trail. 9. Unauthorized airstrips are not maintained by the Department of Natural Resources. Use of airstrips on state land that are not authorized is at your own risk. 10. Staking map tables represent only selected coordinates for quick reference in locating staking area boundaries. There may or may not be monuments at these coordinates. 11. See the general staking instructions and area-specific supplemental staking instructions for additional information.

Miles





cwf 12/23/08 cosna2.mxd

