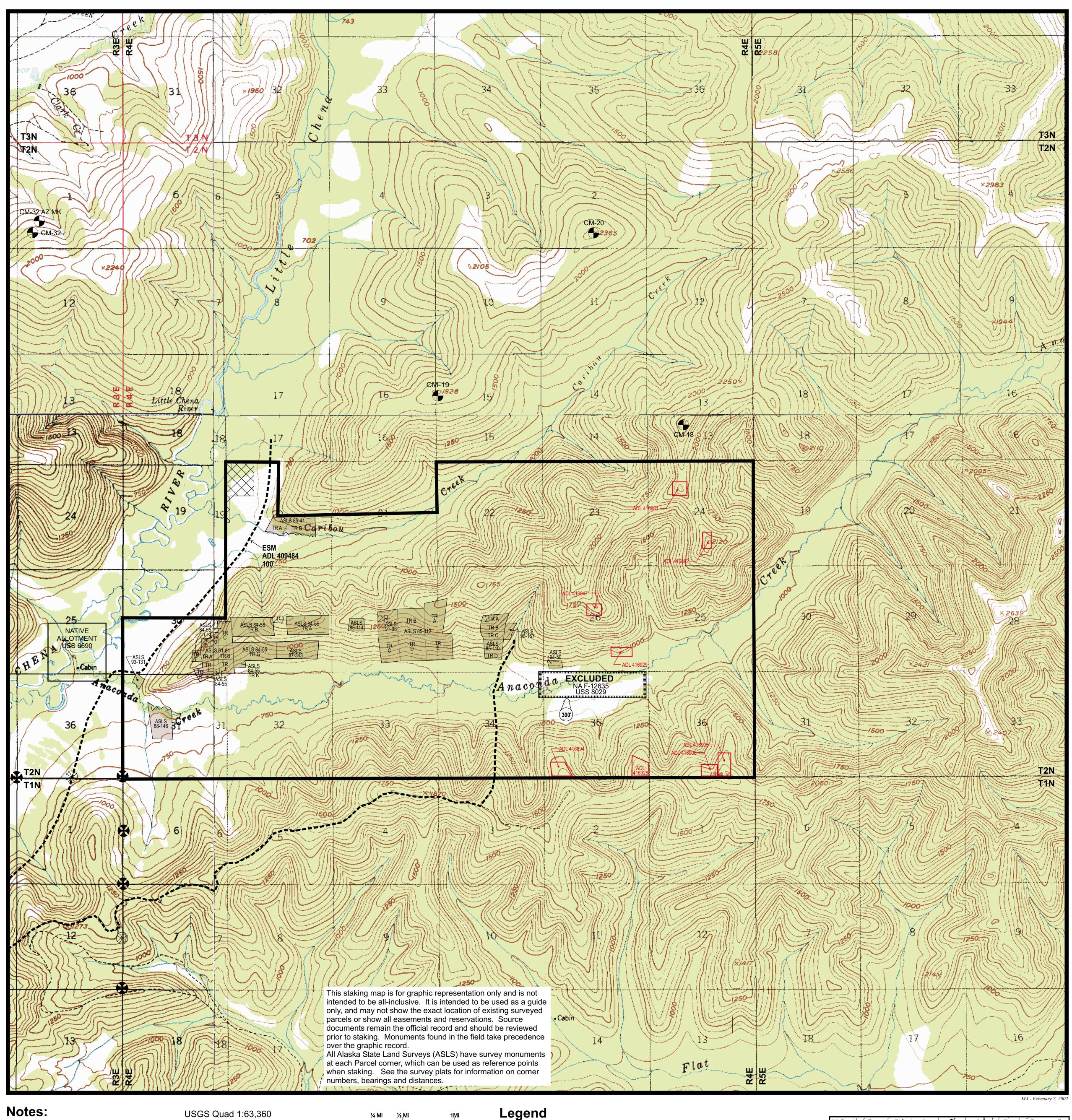
OFFERING NO. 2 - SUMMER 2002 Northern Region

## Staking Map: CARIBOU CREEK

Remote Recreational Cabin Site Area No. 11103



## **Notes:**

Maximum parcel size 20 acres. Minimum parcel size 5 acres.

USGS Quad 1:63,360 Big Delta D-6 & Fairbanks D-1 T. 2 N., R. 4 E. Fairbanks Meridian Staking authorizations: 20.

2000' 1000'

400 200 0

Staking period: 9-27-02 to 1-27-03. All parcels staked on lands owned by the State of Alaska that contain land within 50 feet of a surveyed or protracted (unsurveyed) section line, or that are bisected by such section line(s), are subject to a 50-foot wide easement on each side of the section line, which is reserved to the State of Alaska for public highways under AS 19.10.010.

There is a 100-foot building setback on each side of Anaconda Creek. All cabin sites are subject to a 50-foot public access easement and 100-foot building setback from the ordinary high water line of all water bodies. Some water bodies may have staking setbacks or water frontage limitations. Trail easements have not been verified and their actual location may differ on the ground. Not all existing trails may be shown. Labeling of these trails does not guarantee the existence of a trail or its use. It is intended as a

research tool. Staking is not allowed across any navigable water body.

Staking is not allowed around abandoned or unauthorized improvements,

There are access easements along most parcel boundaries. Check the

including structures or airstrips; a staking setback is required.

## 6000' Feet

**+** 

1200

800

1/4 Km 1/2 Km

SCALE 1" = 2000'

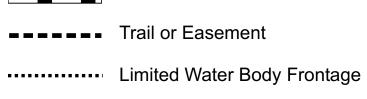
1 Meter = 3.2808333 US feet, 1 US acre = 0.4047 Hectares

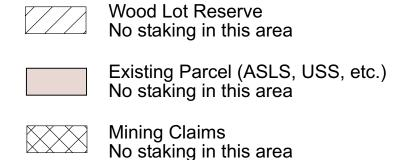
Staking Area Boundary

Staking Setback

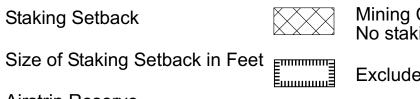
Airstrip Reserve

No staking in this area





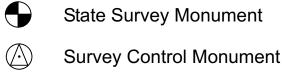
Reserved Use Area No staking in this area

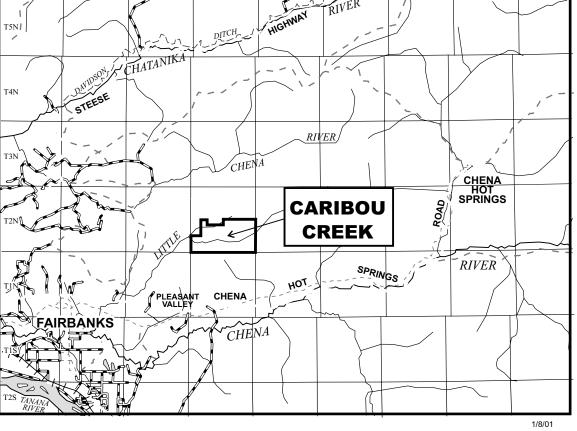


**Excluded Area** 



**BLM Monument of Record** 





**VICINITY MAP** USGS QUADS BIG DELTA, CIRCLE, FAIRBANKS, LIVENGOOD ALASKA

survey plats for additional information. This area is subject to Fairbanks North Star Borough platting authority.