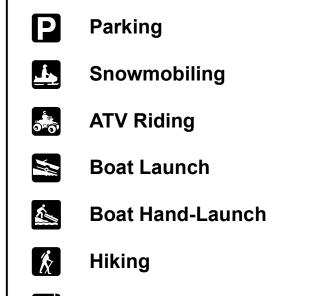


## MASTADON TRAIL CHENA RIVER STATE RECREATION AREA








**Public-Use Cabin** 

Campground

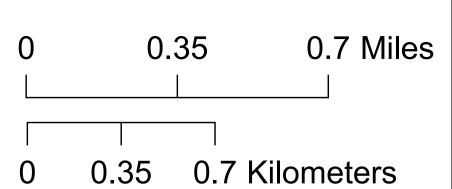
■ 1.0 Non-Motorized Trail (Hiking) Intermittent Trail or Trailless Route (Hiking) \_\_\_\_\_ Multi-Use Trail (ATV) • 1.0 Winter Trail (Snowmobiling) **Point of Interest** Trail Intersection **♦** Granite Tors Picnic Shelter Lake/River **Emergency Trail Shelter** Wetland Twin Bears Camp

Military Land (Permit Required)

**Private Property** 



Projected Coordinate System: NAD 83, State Plane Alaska, Zone 3 Contour Interval: 100 Feet 1:44,000



March 20, 2013. Cartographer: Justin Wholey.

This map represents differential GPS data collected during the Alaska State Parks Trail Inventory Project. that was conducted in conjunction with the National Park Service (NPS) Rivers and Trails Conservation Assistance (RTCA) program, Alaska Department of Natural Resources (ADNR), Division of Parks and Outdoor Recreation (DPOR), and Chena River State Recreation Area.

Alaska State Parks Northern Area Office: (907) 451-2695. Alaska State Parks: http://dnr.alaska.gov/parks

Emergency: 911, Alaska State Troopers: (907) 451-5100.

The State of Alaska makes no expressed or implied warranties (including warranties of merchantability and fitness) with respect to the character, function, or capabilities of this product or its appropriateness for any user's purposes. In no event will the State of Alaska be liable for any incidental, indirect, special, consequential or other damages suffered by the user or any other person or entity whether from use of the product, any failure thereof or otherwise, and in no event will the State of Alaska's liability to you or anyone else exceed the fee paid for the product.

