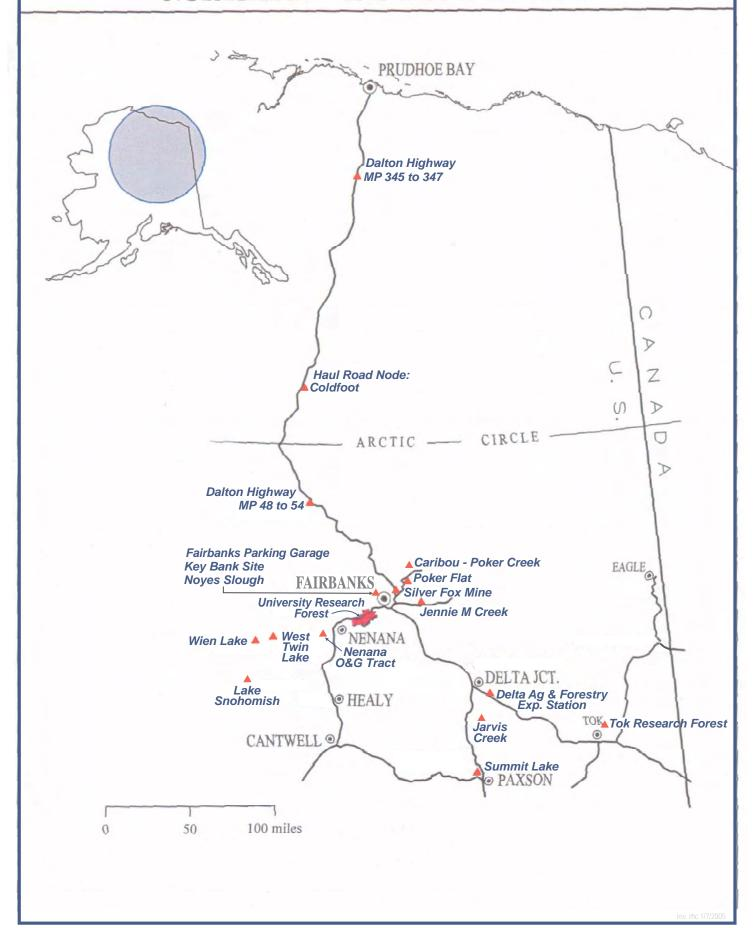
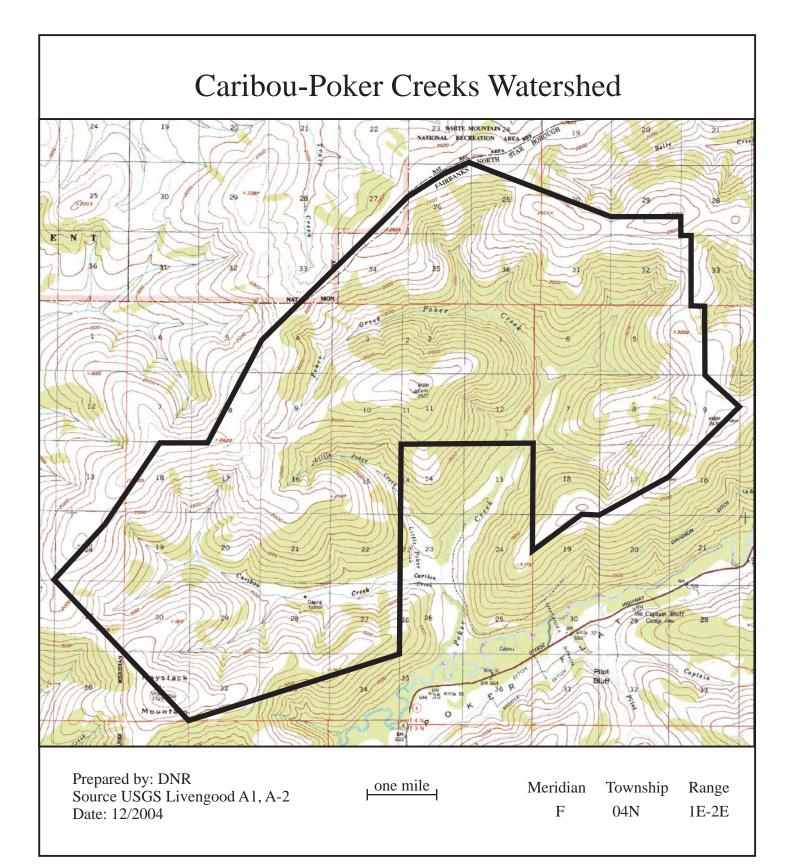
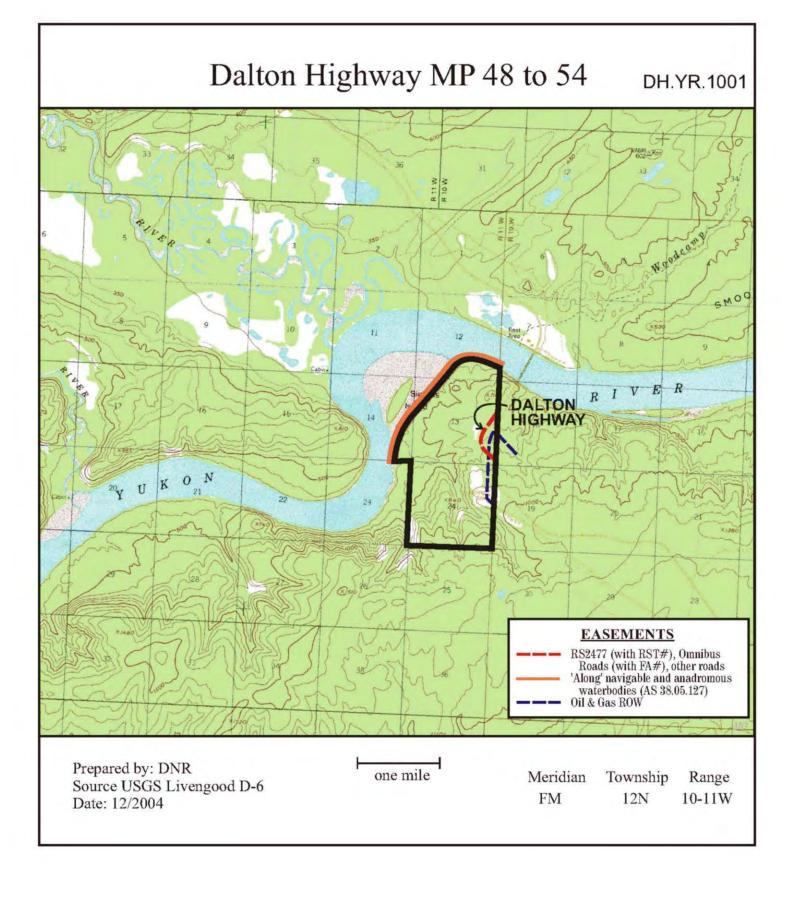
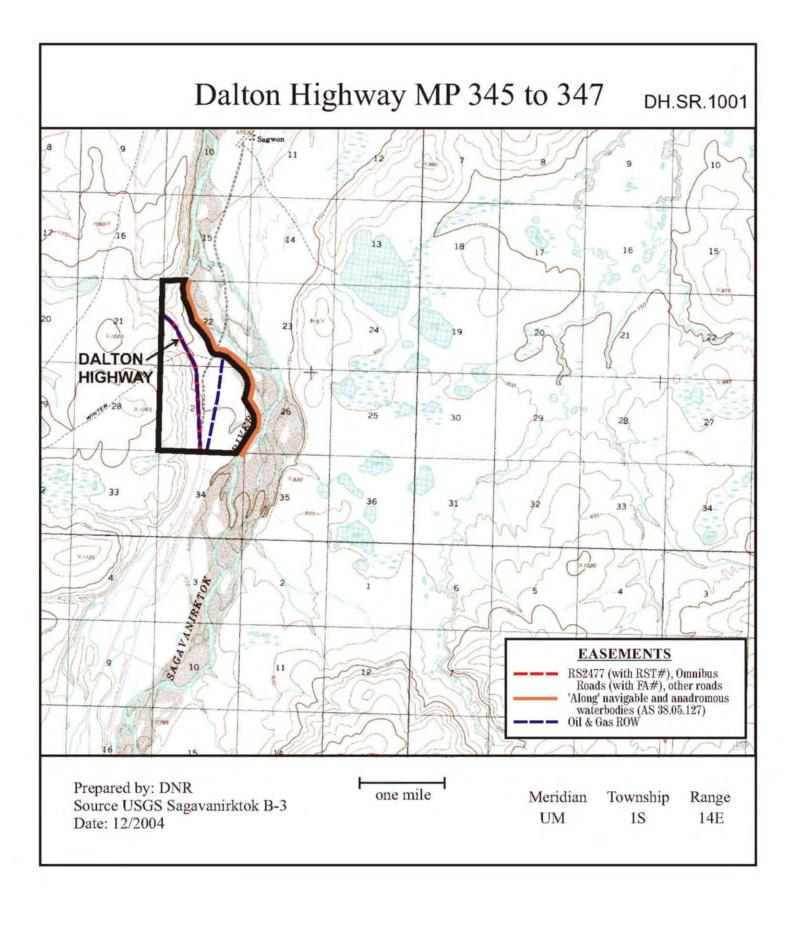
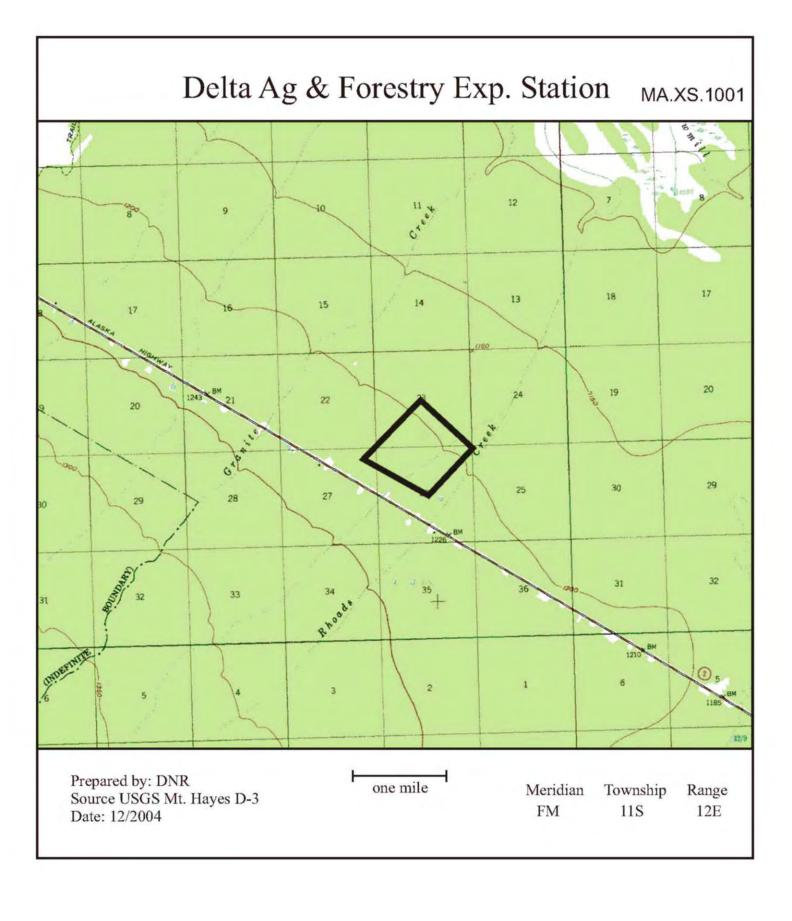
#### **NORTHERN - INTERIOR REGION**





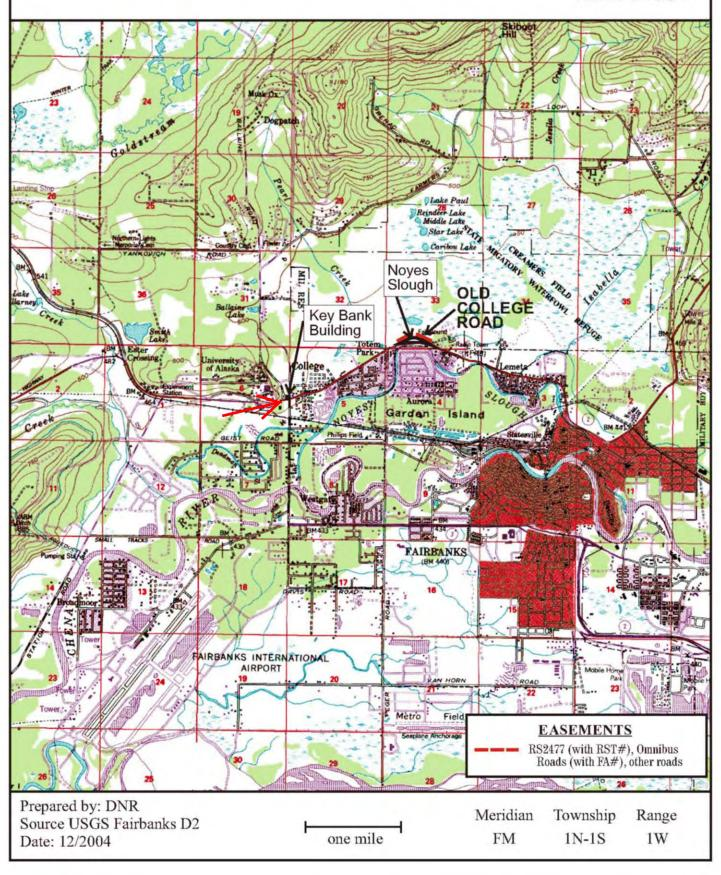






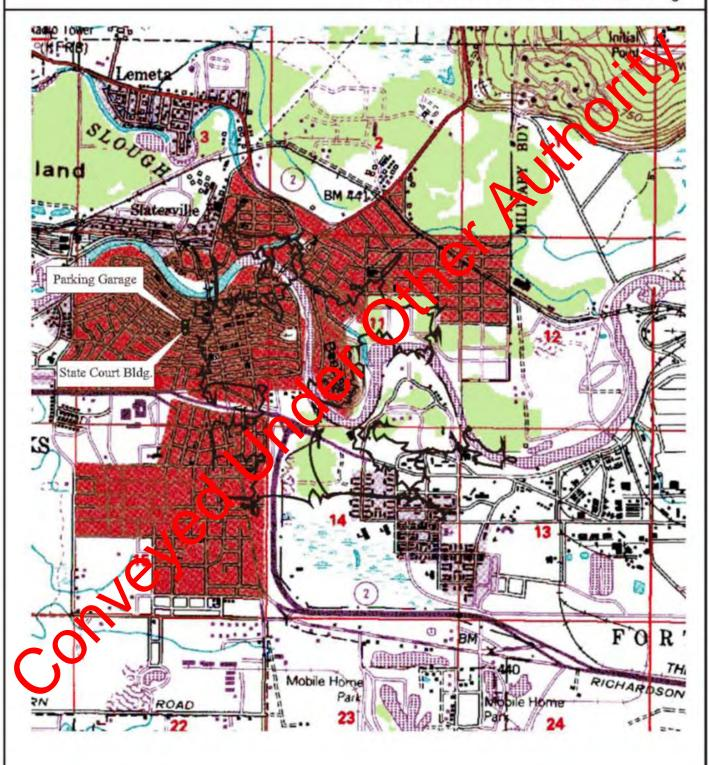
### Fairbanks Area Parcels

N2.FA.1003 N2.FA.1004



### Fairbanks Downtown Parcels

N2.FA.1001 Parking Garage N2.FA.1002 Old State Court Building



Prepared by: DNR

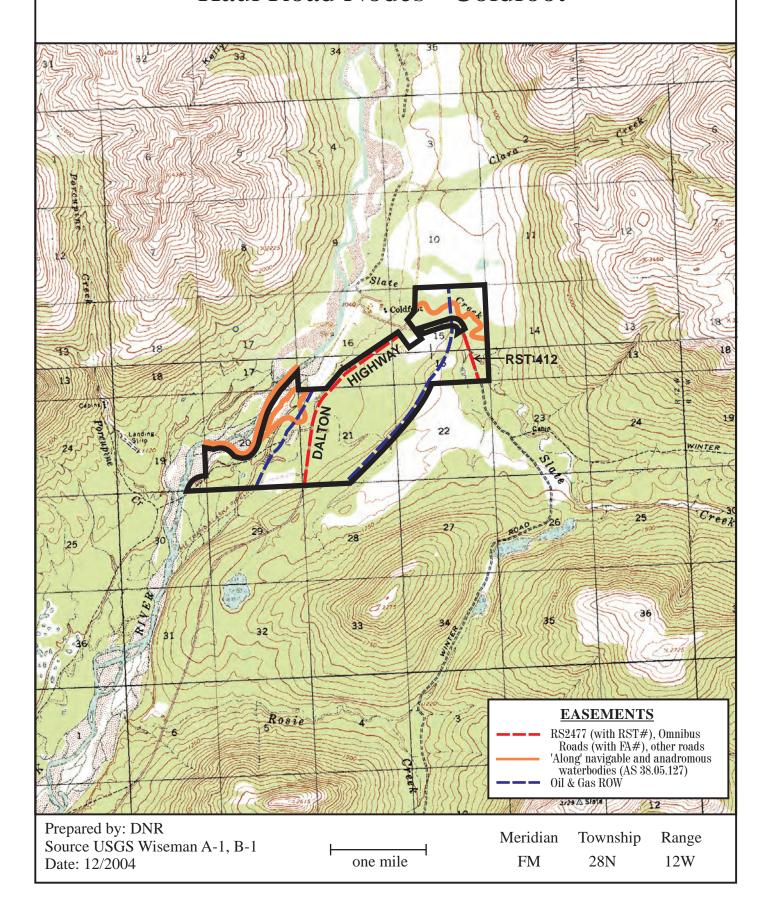
Source USGS Fairbanks D-2

Date: 12/2004

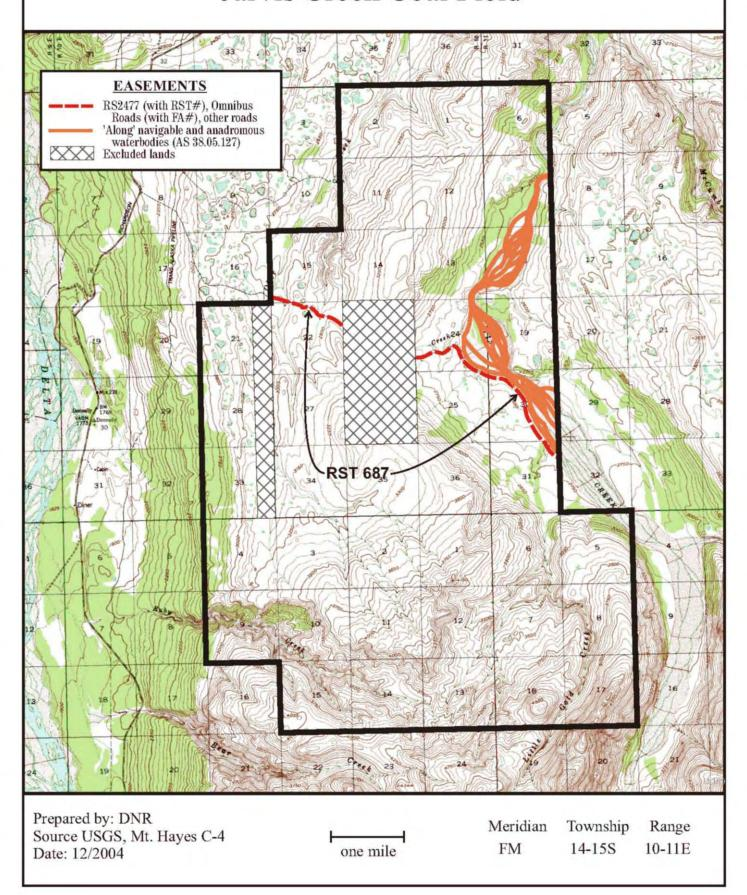
1/2 mile

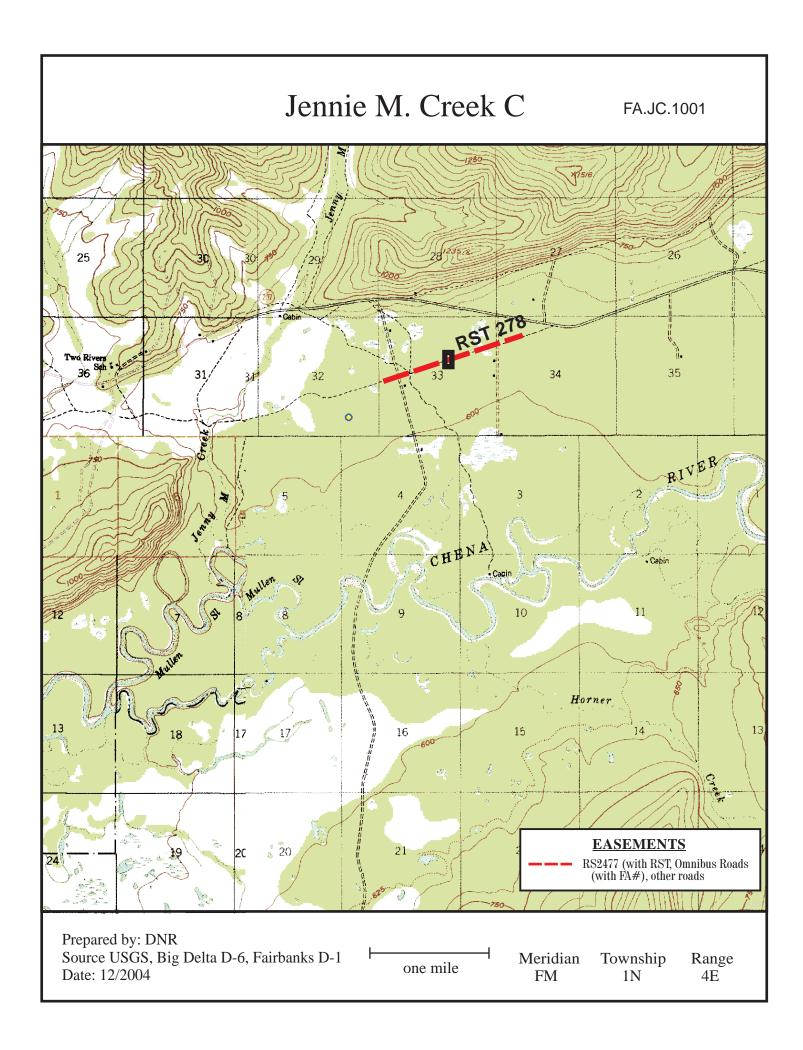
Meridian Township Range F 1S 1W

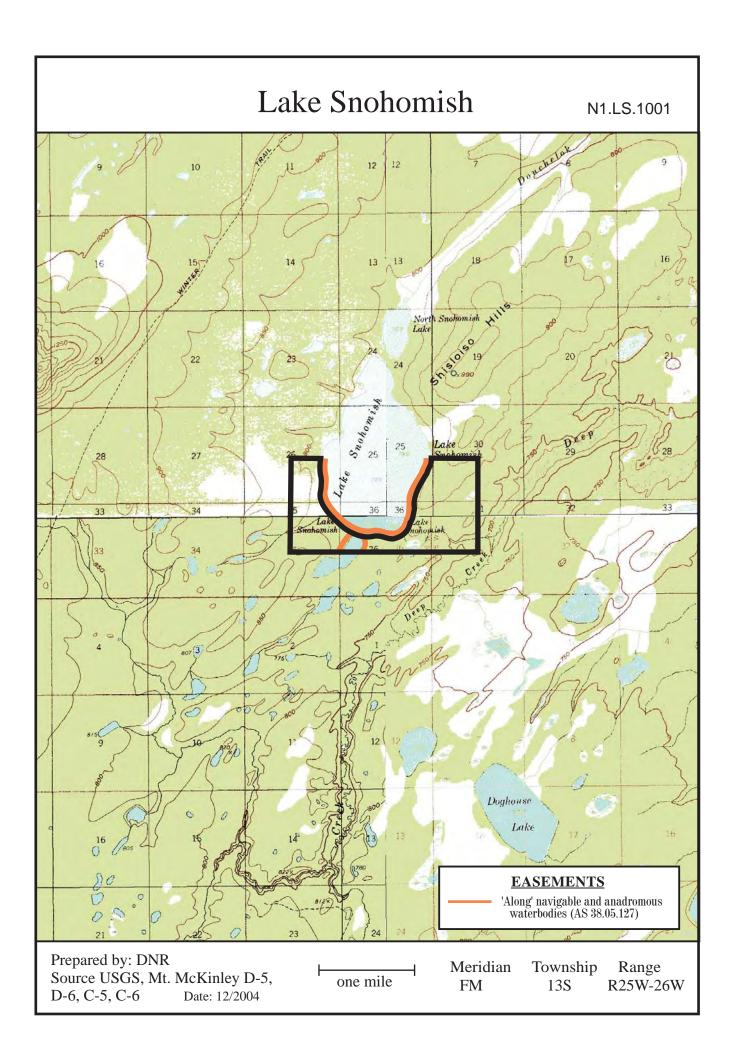
### Haul Road Nodes - Coldfoot MA.HR.1001



### Jarvis Creek Coal Field







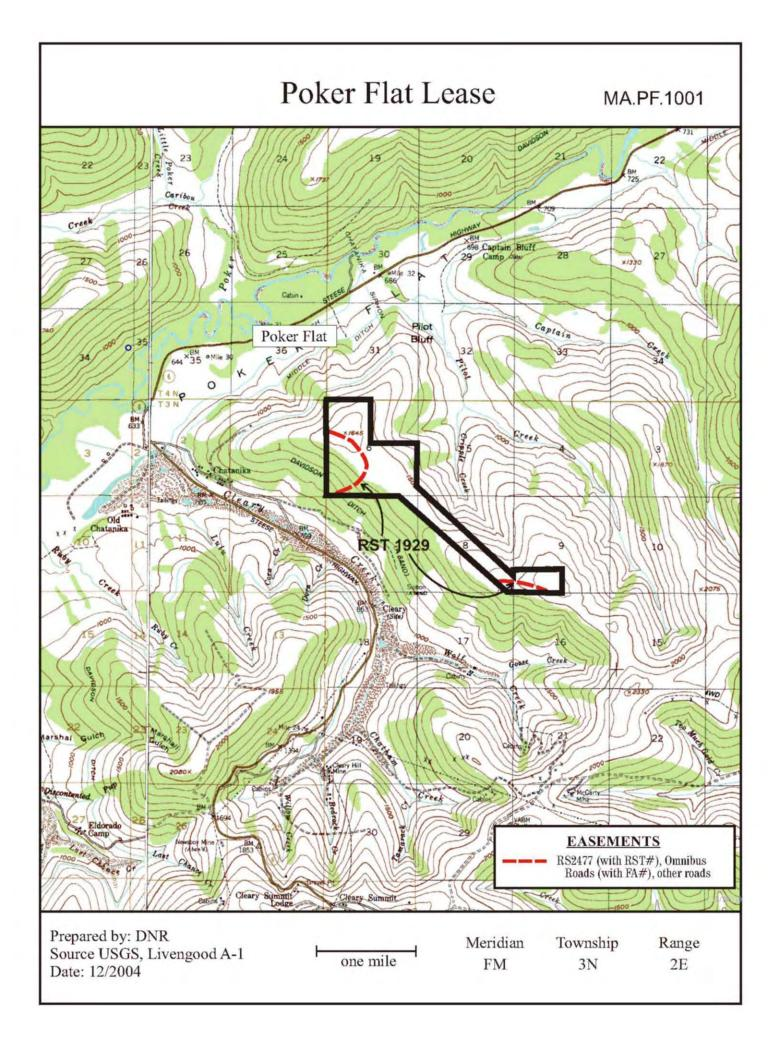
# Nenana Oil & Gas Tract ear Lake Little ADL 409501 **RST 346** Julius **EASEMENTS** RS2477 (with RST#), Omnibus Roads (with FA#), other roads 'Along' navigable and anadromous waterbodies (AS 38.05.127) Mineral Estate only

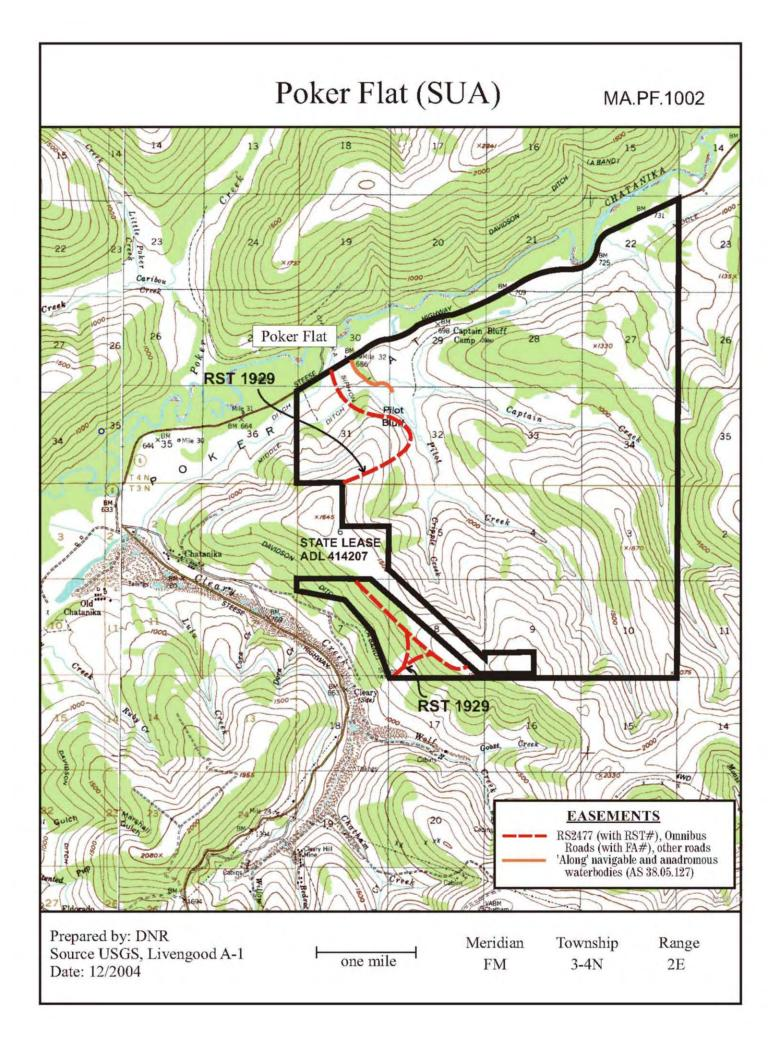
Prepared by: DNR
Source USGS, Fairbanks B-5 B-6, C-5, C-6
Date: 12/2004

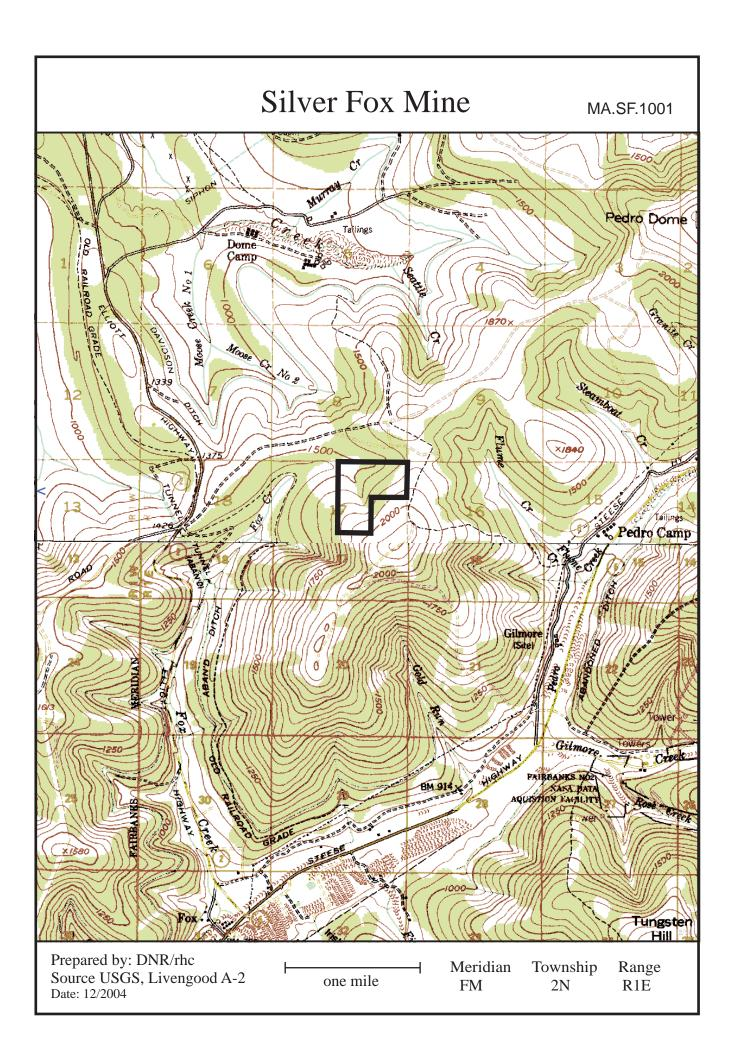
6 miles

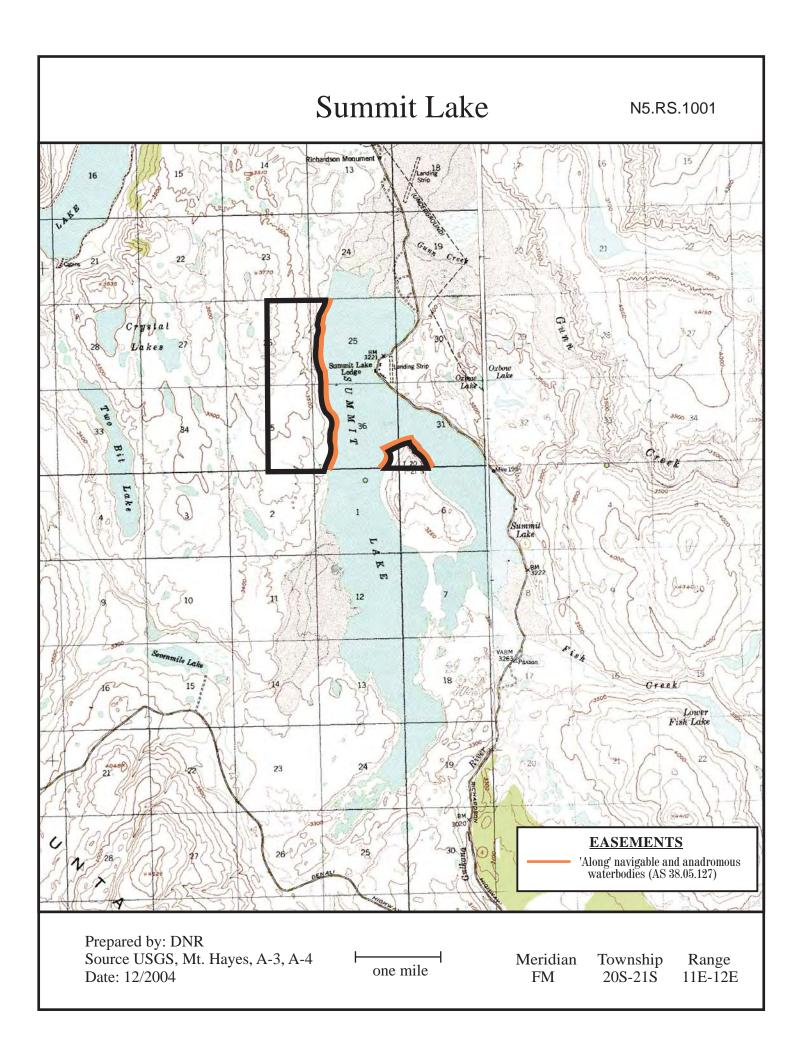
Meridian FM Township 3, 4, 5, 6S

Range 8, 9, 10, 11E



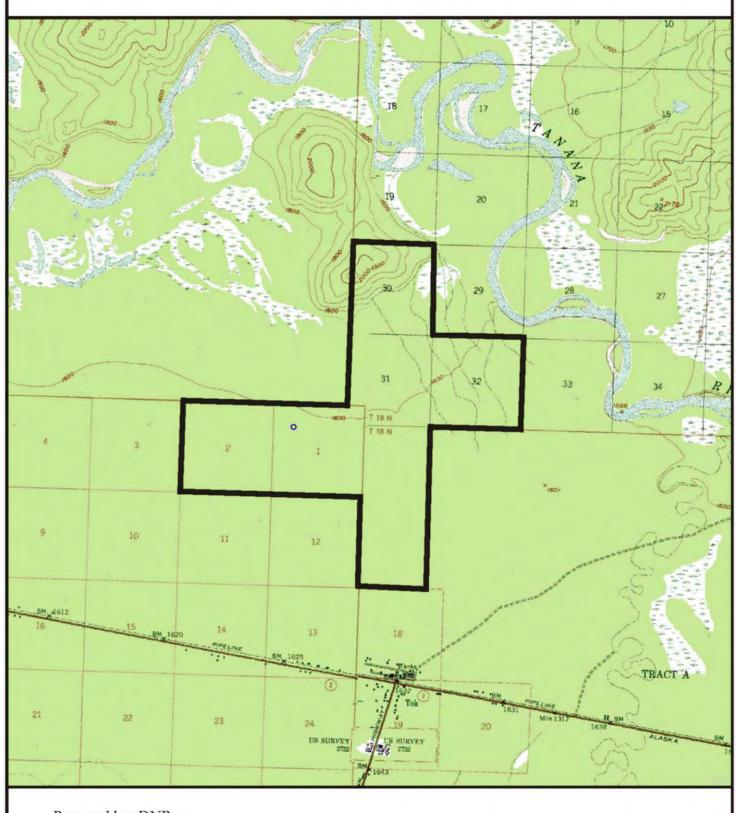






### Tok Research Forest

TV.RF.1001



Prepared by: DNR

Source USGS, Tanacross B-4, B-5

Date: 12/2004

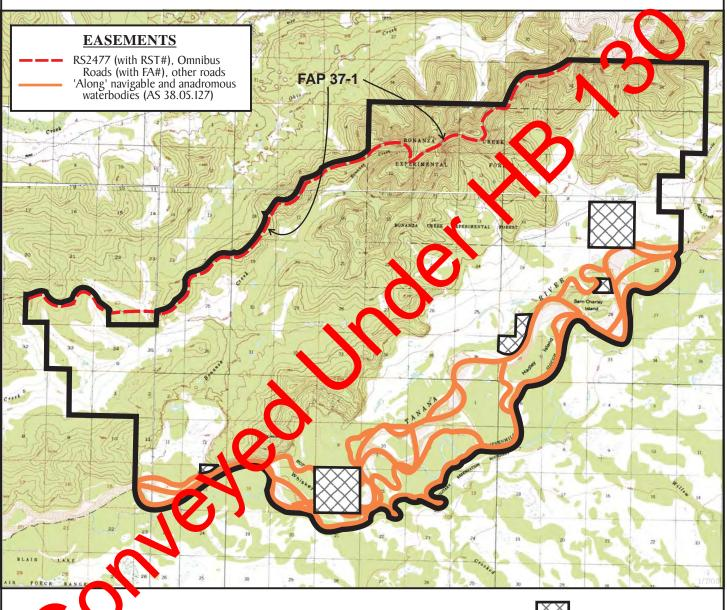
one mile

Meridian CRM Township 18-19N

Range 12-13E

## University Research Forest

NS.EX.1002



Repared S.DNR; rhc Source USGS Fairbanks C-3, D-3, D-4 Da. 12/2004

one mile

Exc

**Excluded Lands** 

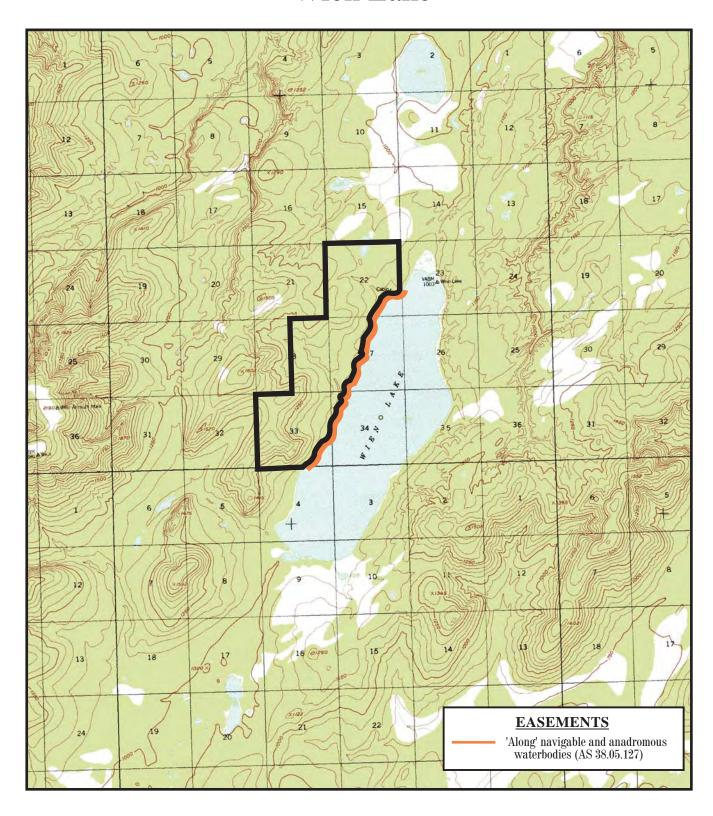
Meridian Township FM 1-3S

ownship Range -3S 3W-5W

### West Twin Lake N1.WT.1001 12 16 16 22 20 23 27 28 30 25 26 27 34 32 31 33 10 12 17 **EASEMENTS** 'Along' navigable and anadromous waterbodies (AS 38.05.127) Prepared by: DNR Source USGS, Kantishna River B-2 Township Range Meridian one mile 16-17W Date: 12/2004 FM 5-6S

### Wien Lake

N5.WL.1001



Prepared by: DNR

Source USGS, Kantishna River B-3

Date: 12/2004



Meridian FM Township 6S-7S

Range 19W