# LAND USE DESIGNATIONS

Designations in CAPITAL LETTERS are primary designations; those in lower case letters are secondary designations; areas shown with stars \* are proposed for legislative or administrative designation. Statements in *italics* indicate whether areas are open or closed to mineral location and coal leasing; all areas are available for oil and gas leasing.

### **MGT UNIT 1 – DENALI HIGHWAY**

- 1a PRIMARILY PRIVATE LANDS (includes Native land selections that are not likely to be conveyed to Native ownership)
- 1b PUBLIC REC., WILDLIFE HAB.; forestry; Open
- 1c PUBLIC REC., WILDLIFE HAB.; forestry; Open

#### MGT. UNIT 2 - NELCHINA PUBLIC USE AREA

- \*2a PUBLIC RECREATION, WILDLIFE HABITAT; forestry; Open
- ★2b PUBLIC RECREATION, WILDLIFE HABITAT; Open

### MGT. UNIT 3 - WEST SIDE

- 3a PUBLIC RECREATION, WILDLIFE HABITAT; grazing, remote cabins; Open
- \*3b PUBLIC RECREATION, WILDLIFE HABITAT; forestry; Open
- 3c PUBLIC RECREATION, WILDLIFE HABITAT; grazing, remote cabins; Open
- 3d PUBLIC RECREATION, WILDLIFE HABITAT; remote cabins; Open

(FM)

(SM)

LAND STATUS

FEDERAL

STATE

1C

## STATE SELECTED

PRIVATE (includes Native, Native selected, university, university selected, and other private lands)

NOTE: This information has been generalized to show ownership in blocks of approximately 320 acres or greater. Hence, many isolated private lots are not shown, e.g., many lakes which appear public are ringed with private lots.

 Cantwell T 17 S

Coribou Pos

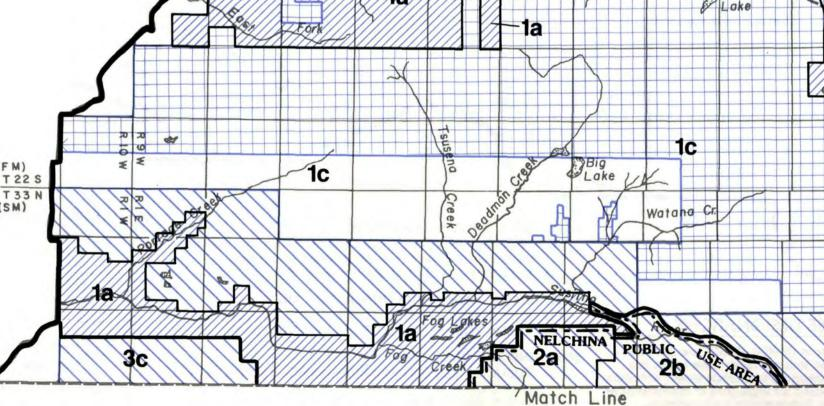
1a

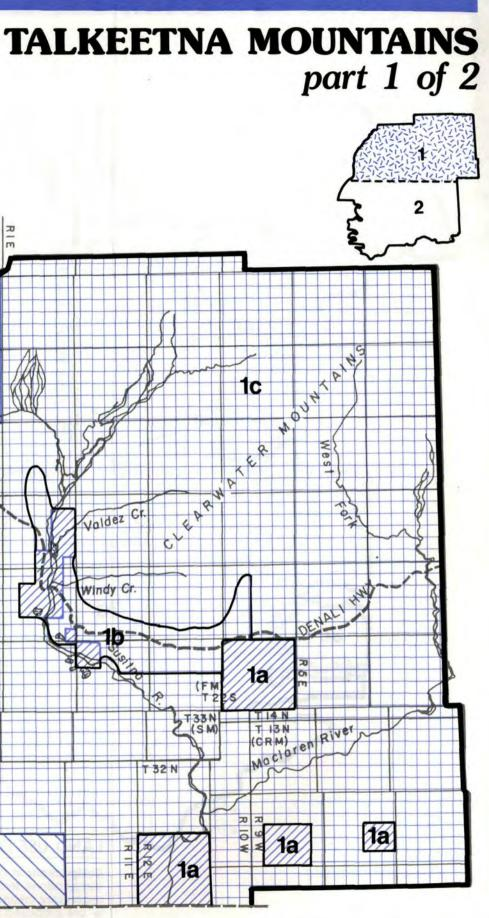
N Map Scale 1:500,000

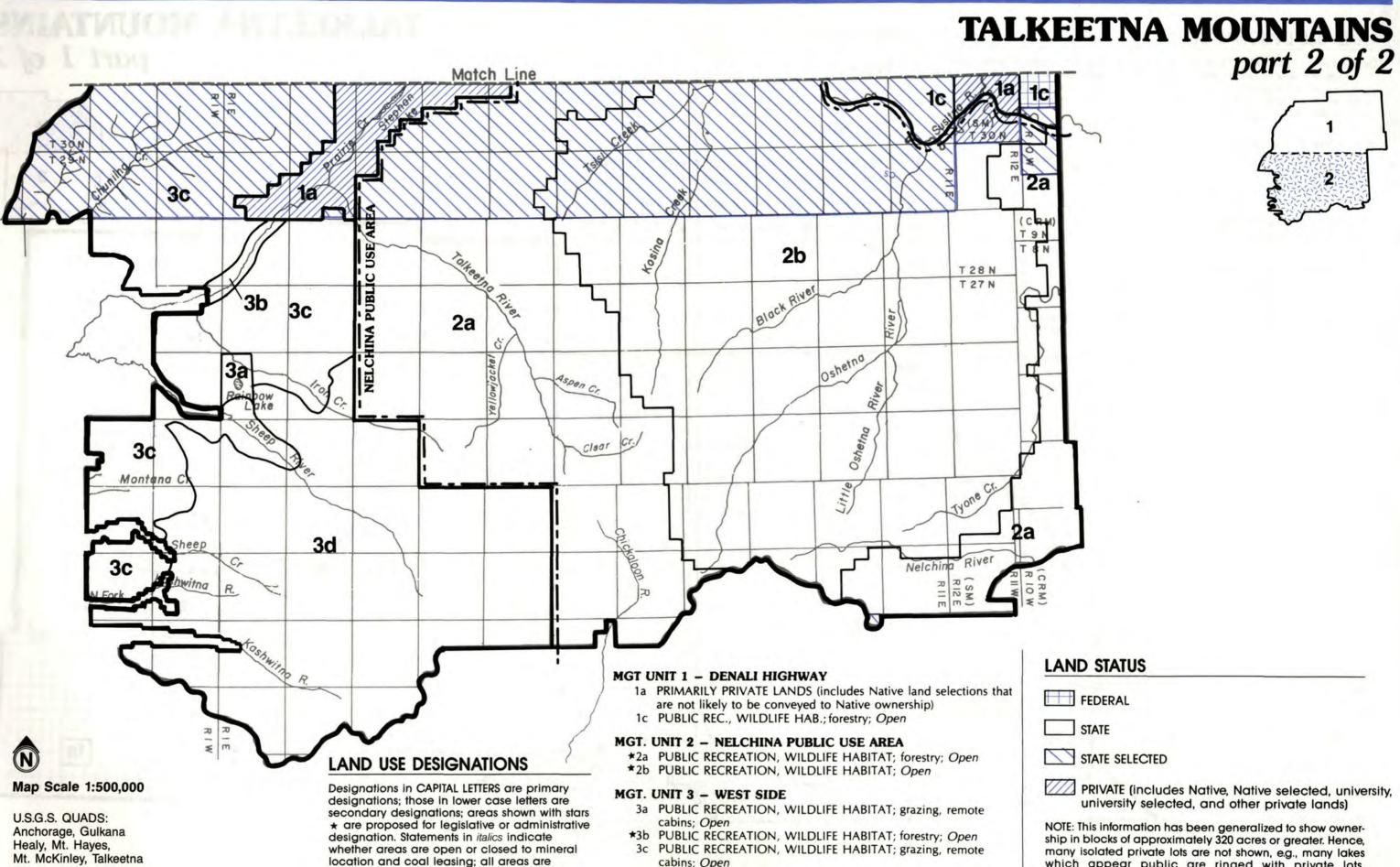
U.S.G.S. QUADS: Anchorage, Gulkana Healy, Mt. Haves. Mt. McKinley, Talkeetna Talkeetna Mts., Valdez

T 18 S

AButte







Talkeetna Mts., Valdez

available for oil and gas leasing.

3d PUBLIC RECREATION, WILDLIFE HABITAT; remote cabins; Open

which appear public are ringed with private lots.