



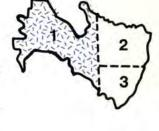
STATE SELECTED

BOROUGH

PRIVATE (Includes Native, Native selected, university, university selected, and other private lands)

PAST STATE AND BOROUGH LAND SALES

NOTE: This information has been generalized to show ownership in blocks of approximately 320 acres or greater. Hence, many isolated private lots are not shown, e.g., many lakes which appear public are ringed with private lots.



Designations in CAPITAL LETTERS are primary designations; those in lower case letters are secondary designations; areas shown with stars * are proposed for legislative or administrative designation. Statements in *italics* indicate whether areas are open or closed to mineral location and coal leasing; all areas are

1a WATER RESOURCES, WILDLIFE HAB.; forestry, public rec.; Open *1b WATER RESOURCES, WILDLIFE HAB.; forestry, public rec.; Open

MGT. UNIT 2 - KICHATNA/NAKOCHNA

2a PUBLIC REC., WILDLIFE HAB.; forestry, remote cabins; Open 2b SETTLEMENT (past remote parcel areas); forestry, public rec., wildlife habitat; Closed 2c SETTLEMENT (existing subdivisions); forestry, publc rec., wildlife habitat; Closed 2d PUBLIC REC., WATER RES., WILDLIFE HAB.; forestry; Open 2e PUBLIC REC., WILDL. HAB.; Open 2f RESOURCE MGMT .- Values: For., Settl., Wildl. Hab.; Open

MGT. UNIT 3 - SKWENTNA RIVER/HAYES RIVER

3a FORESTRY, PUBLIC REC., WATER RES., WILDIFE HAB.; remote cabins; Open 3b SETTL.; for., pub. rec., wildl. hab.; Closed Prior to Disposal #3c WATER RESOURCES, WILDLIFE HAB .: forestry, public rec; Open

4a PRIMARILY PRIVATE LAND (Native land and existing state subdivision); Closed

4b FORESTRY, PUBLIC RECREATION, WATER RESOURCES, WILDLIFE HABITAT;

4d BOROUGH LAND BANK - Values: Public Recreation, Settlement, Wildlife

SETTLEMENT (existing subdivision); forestry, public recreation, wildlife habitat;

5a FORESTRY, PUBLIC RECREATION, WATER RESOURCES, WILDLIFE HABITAT;

5b RESOURCE MGT. - Values: Agriculture, Forestry, Public Recreation, Settlement,

6a WATER RES., WILDLIFE HAB.; forestry, pub. rec., remote cabins; Open 6b RESOURCE MGT./BOROUGH LAND BANK - Values: Agriculture, Forestry, Settlement, Wildlife Habitat; Partially Open

★7a FORESTRY, PUBLIC RECREATION, WILDLIFE HABITAT; Partially Open *76 PUBLIC RECREATION, WATER RESOURCES, WILDLIFE HABITAT; forestry; Closed 7c SETTLEMENT; forestry, public recreation, wildlife habitat; Closed prior to Disposal

8a SETTLEMENT (past remote parcel offering); forestry, public recreation, wildlife habitat;

LAND USE DESIGNATIONS

Designations in CAPITAL LETTERS are primary designations; those in lower case letters are secondary designations; ateas shown with stars \star are proposed for legislative or administrative designation. Statements in *italics* indicate whether areas are open or closed to mineral location and coal leasing; all areas are available for oil and gas leasing.

MGT. UNIT 4 - SKWENTNA FLATS

- 4b FORESTRY, PUBLIC RECREATION, WATER RESOURCES, WILDLIFE HABITAT; remote cabins; *Open*
- 4c SETTLEMENT (part past remote parcel offering); forestry, public recreation, wildlife habitat; *Closed*
- 4e SETTLEMENT (existing subdivision); forestry, public recreation, wildlife habitat; *Closed*

MGT. UNIT 5 – MIDDLE YENTNA

- 5a FORESTRY, PUBLIC RECREATION, WATER RESOURCES, WILDLIFE HABITAT; Open
- 5b RESOURCE MGT. Values: Agriculture, Forestry, Public Recreation, Settlement, Wildlife Habitat; *Open*
- 5c SETTLEMENT (existing subdivision); forestry, public recreation, wildlife habitat; *Closed*
- 5d COMMERCIAL DEV., PUBLIC REC., WILDLIFE HABITAT; forestry; Closed
- 5e SETTLEMENT; forestry, public recreation, wildlife habitat; *Closed* prior to Disposal
- *5f FORESTRY, PUBLIC RECREATION, WATER RESOURCES, WILDLIFE HABITAT; Open

MGT. UNIT 6 – ALEXANDER CREEK

- 6a WATER RES., WILDLIFE HAB.; forestry, pub. rec., remote cabins; Open
- 6b RÉSOURCE MGT./BOROUGH LAND BANK Values: Agriculture, Forestry, Settlement, Wildlife Habitat; *Partially Open*
- 6c SETTLEMENT; forestry, public recreation, wildlife habitat; *Closed* prior to Disposal
- *6d PUBLIC RECREATION, WATER RESOURCES, WILDLIFE HABITAT; forestry; *Closed*

MGT. UNIT 7 - LAKE CREEK

*7a FORESTRY, PUBLIC RECREATION, WILDLIFE HABITAT; Partially Open

- ★7b PUBLIC RECREATION, WATER RESOURCES, WILDLIFE HABITAT; forestry; Closed
- 7c SETTLEMENT; forestry, public recreation, wildlife habitat; *Closed* prior to Disposal

MGT UNIT 8 - McDOUGAL

8a SETTLEMENT (past remote parcel offering); forestry, public recreation, wildlife habitat; *Closed*

8b RESOURCE MGT. – Values: Agriculture, Forestry, Settlement, Wildlife Habitat; Open

MGT. UNIT 9 – KAHILTNA RIVER

- 9a PUBLIC RECREATION, WILDLIFE HABITAT; forestry; Open
 9b BOROUGH LAND BANK Values: Commercial Development, Forestry, Public Recreation, Settlement, Wildlife Habitat; Open
- 9c RESOURCE MGT. Values: Agriculture, Forestry, Settlement, Wildlife Habitat; Open
- 9d SETTLEMENT (past remote parcel offering); forestry, public recreation, wildlife habitat; *Closed*

MGT. UNIT 10 - PARKER LAKE

10a FORESTRY, PUBLIC RECREATION, WILDLIFE HABITAT; Partially Open 10b SETTLEMENT; agriculture, forestry, public recreation, settlement, wildlife habitat; Closed Prior to Disposal

MGT. UNIT 11 – KAHILTNA/KROTO

- *11a FORESTRY, WATER RESOURCES, WILDLIFE HABITAT; public recreation; Open except along Chijuk Creek
- *11b PUBLIC REC., WATER RESOURCES, WILDLIFE HABITAT; forestry; Closed
- 11c PUBLIC RECREATION; forestry, wildlife habitat; Closed
- 11d SETTLEMENT (past remote parcel offering); forestry, public recreation, wildlife habitat; *Closed*
- 11e SETTLEMENT; forestry, public recreation, wildlife habitat; *Closed Prior to Disposal*
- 11f WATER RESOURCES, WILDLIFE HABITAT; forestry, public recreation, remote cabins; *Open*
- 11g AGRICULTURE ; forestry, public recreation, wildlife hab.; *Closed* along Chijuk Creek ;Rest of Unit: Closed Prior to Disposal

MGT. UNIT 12 – DESHKA FLATS

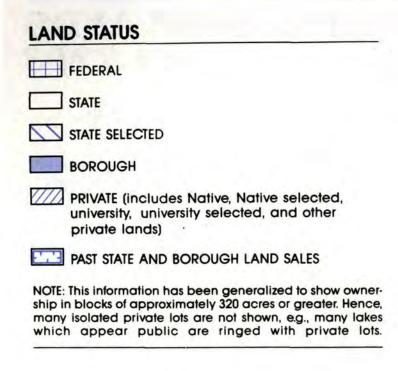
- 12a RESOURCE MGT. Values: Agriculture, Forestry, Settlement, Wildlife Habitat; Open
- *12b FORESTRY, PUBLIC RECREATION, WILDLIFE HABITAT; Open 12c SETTLEMENT (existing subdivision); forestry, public recreation, wildlife habitat; Closed
- 12d SETTLEMENT; forestry, public recreation, wildlife habitat; *Closed Prior to Disposal*

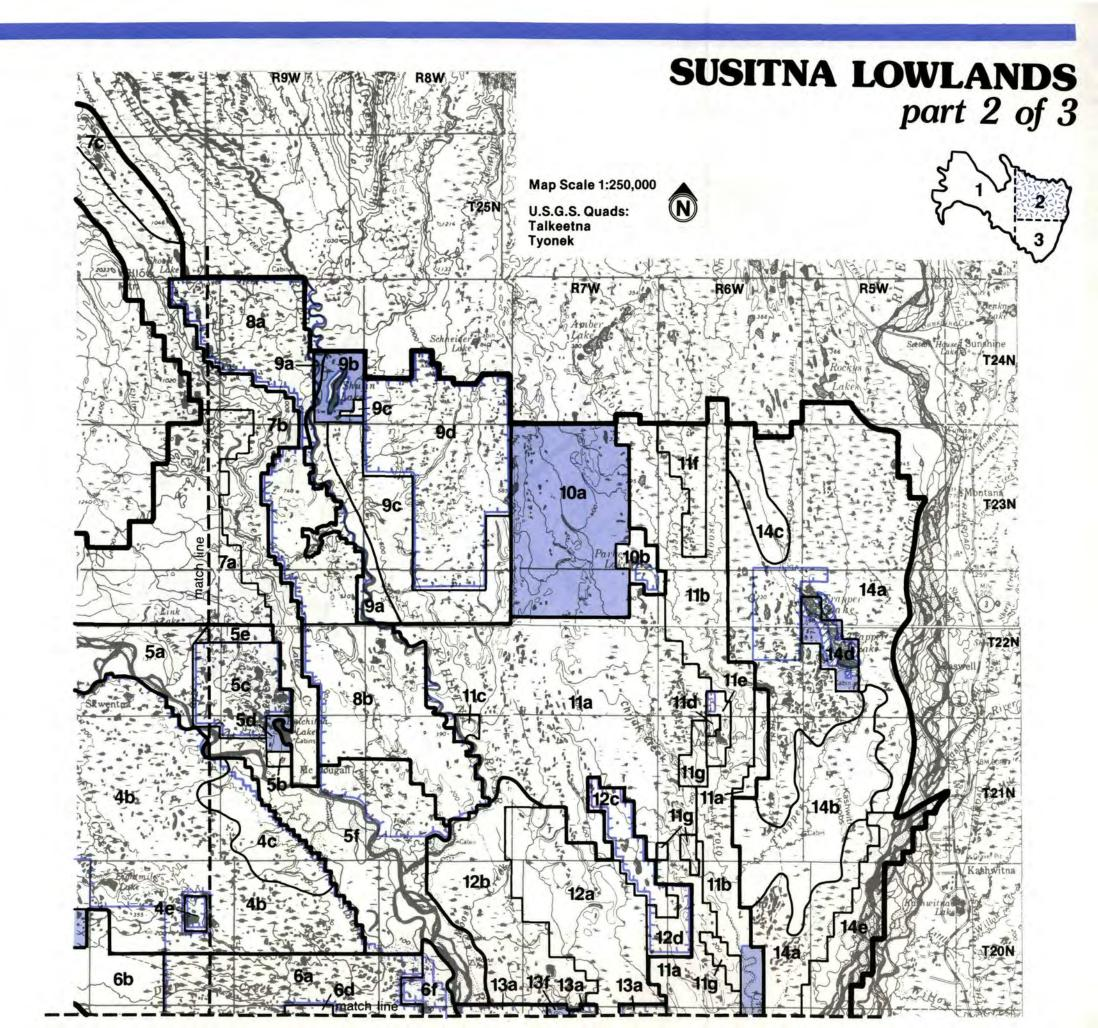
MGT. UNIT 13 - YENTNA-SUSITNA DELTA

- 13a SETTLEMENT (existing subdivision & past remote parcel & homestead offerings); forestry, public recreation, wildlife habitat; *Closed*
- 13b FORESTRY, PUBLIC RECREATION, WILDLIFE HABITAT; Open
- 13c SETTLEMENT; forestry, public recreation, wildlife habitat; *Closed Prior to Disposal*
- *13d WATER RES., WILDLIFE HABITAT; public recreation, forestry; Closed
- *13e PUBLIC RECREATION, WATER RESOURCES, WILDLIFE HABITAT; forestry; *Open*
- 13f BOROUGH LAND BANK Values: Forestry, Public Recreation, Settlement, Wildlife Habitat; Open
- 13g AGRICULTURE ; forestry, public recreation, wildlife habitat; *Closed Prior to Disposal*

MGT. UNIT 14 – KASHWITNA KNOBS

- 14a WATER RES., WILDLIFE HAB.; forestry, public rec., remote cabins; *Open*
- 14b AGRICULTURE; forestry, public recreation, settlement, wildlife habitat; *Closed Prior to Disposal*
- 14c SETTLEMENT; forestry, public recreation, water resources; wildlife habitat; *Closed*
- 14d PRIMARILY PRIVATE LAND
- *14e FORESTRY, PUBLIC RECREATION, WATER RESOURCES, WILDLIFE HABITAT; Open





LAND USE DESIGNATIONS

Designations in CAPITAL LETTERS are primary designations; those in lower case letters are secondary designations; areas shown with stars * are proposed for legislative or administrative designation. Statements in italics indicate whether areas are open or closed to mineral location and coal leasing; all areas are available for oil and gas leasing.

MGT. UNIT 4 - SKWENTNA FLATS

4c SETTLEMENT (part past remote parcel offering); forestry, public recreation, wildlife habitat; Closed

6b

R10W

- 4d BOROUGH LAND BANK Values: Public Recreation, Settlement, Wildlife Habitat; Open
- 4e SETTLEMENT (existing subdivision); forestry, public recreation, wildlife habitat; Closed

MGT. UNIT 5 - MIDDLE YENTNA

★5f FORESTRY, PUBLIC RECREATION, WATER RESOURCES, WILDLIFE HABITAT; Open

MGT. UNIT 6 - ALEXANDER CREEK

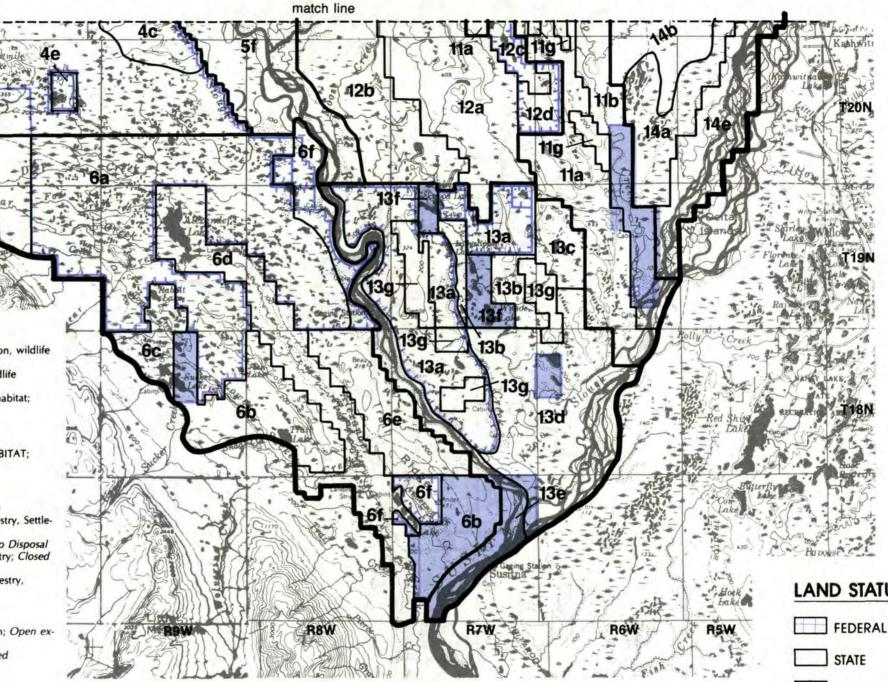
- 6a WATER RES., WILDLIFE HAB.; forestry, pub. rec., remote cabins; Open 6b RESOURCE MGT./BOROUGH LAND BANK - Values: Agriculture, Forestry, Settlement, Wildlife Habitat; Partially Open
- 6c SETTLEMENT; forestry, public recreation, wildlife habitat; Closed prior to Disposal
- ★6d PUBLIC RECREATION, WATER RESOURCES, WILDLIFE HABITAT; forestry; Closed
- ★6e FORESTRY, PUBLIC RECREATION, WILDLIFE HABITAT; Open
- 6f SETTLEMENT (existing subdivisions and past remote parcel offering); forestry, public recreation, wildlife habitat; Closed

MGT. UNIT 11 - KAHILTNA/KROTO

- *11a FORESTRY, WATER RESOURCES, WILDLIFE HABITAT; public recreation; Open except along Chijuk Creek
- *11b PUBLIC REC., WATER RESOURCES, WILDLIFE HABITAT; forestry; Closed
- 11g AGRICULTURE ; forestry, public recreation, wildlife hab.; Closed along Chijuk Creek ; Rest of Unit: Closed Prior to Disposal

MGT. UNIT 12 - DESHKA FLATS

12a RESOURCE MGT. - Values: Agriculture, Forestry, Settlement, Wildlife Habitat; Open



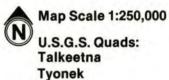
MGT. UNIT 13 - YENTNA-SUSITNA DELTA

13a SETTLEMENT (existing subdivision & past remote parcel & homestead offerings); forestry, public recreation, wildlife habitat; Closed

- 13b FORESTRY, PUBLIC RECREATION, WILDLIFE HABITAT; Open







LAND STATUS



BOROUGH