# **Cochrane Bay**

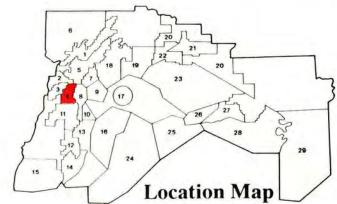
## LAND OWNERSHIP

State Owned

Proposed State Selection

U.S. Forest Service

Subunit Boundary Management Unit Boundary



### RESOURCE INFORMATION\*

#### RECREATION

A Anchorages

Co Campsites

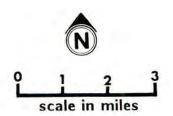
#### CRUCIAL RATED HABITAT

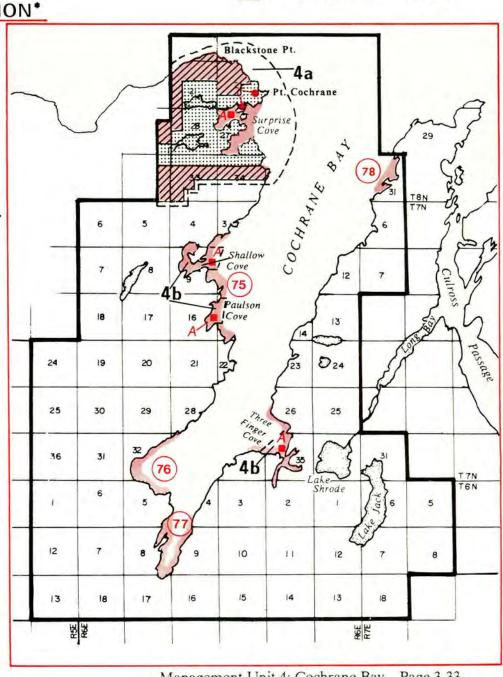
Estuary

Numbered estuaries closed to mineral location. See Appendix D. Example: (73)

\*See page 3-3.

Tidelands outside the designated Subunits are in Subunit 4c





Management Unit 4: Cochrane Bay, Page 3-33